

### Planning Commission Staff Report

Meeting Date: August 7, 2018 Agenda Item: 8D

MASTER PLAN AMENDMENT CASE NUMBER: WMPA18-0005 REGULATORY ZONE AMENDMENT CASE NUMBER: WRZA18-0005

BRIEF SUMMARY OF REQUEST: For possible action, hearing, and discussion

approve a Master Plan Amendment and Regulatory

Zone Amendment.

STAFF PLANNER: Planner's Name: Chris Bronczyk

Phone Number: 775.328.3612

E-mail: <u>Cbronczyk@washoecounty.us</u>

#### **CASE DESCRIPTION**

For possible action, hearing, and discussion to approve a Master Plan Amendment to adjust the boundaries of the existing Rural Residential (RR) and Suburban Residential (SR) master plan designations on the subject property by swapping the designations applicable to two portions of the property; and to approve a Regulatory Zone Amendment that would similarly swap the current zoning designation on portions of the property by changing 0.49 acres of property from Low Density Suburban (LDS) to High Density Rural (HDR); and by changing 0.49 acres of property from High Density Rural (HDR) to Low Density Suburban (LDS).

Applicant: Rubicon Design Group

Property Owner: Wei Yang

Location: 0 Erminia Road, 0 Mario Road APN: 038-656-08; 038-560-29; 038-

560-28

Parcel Size: 4.70 Acres; 2.16 Acres; 4.52

Acres (Total: 11.38 Acres)

Master Plan: Rural Residential (RR)

Suburban Residential (SR)

Regulatory Zone: Low Density Suburban (LDS)

[Max density: 1 Dwelling per 1 acre]; High Density Residential (HDR)[Max density: 1 dwelling

per 2.5 acres]

Area Plan: Verdi

Citizen Advisory West Truckee Meadows/Verdi

Board: Township

Development Authorized in Article 820,

Code: Amendment of Master Plan; and

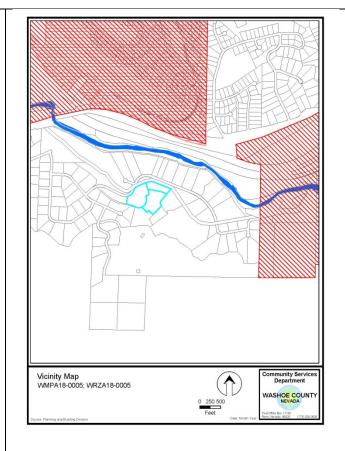
Article 821, Amendment of

Regulatory Zone

Commission

5 - Commissioner Herman

District:



#### STAFF RECOMMENDATION

**APPROVE** 



**DENY** 

#### POSSIBLE MOTION FOR MASTER PLAN AMENDMENT

I move that, after giving reasoned consideration to the information contained in the staff report and information received during the public hearing, the Washoe County Planning Commission adopt the resolution contained at Exhibit A of this staff report to amend the Master Plan as set forth in Master Plan Amendment Case Number WMPA18-0005 having made the following five findings in accordance with Washoe County Code Section 110.820.15(d). I further move to certify the resolution and the proposed Master Plan Amendments in WMPA18-0005 as set forth in this staff report for submission to the Washoe County Board of County Commissioners and authorize the chair to sign the resolution on behalf of the Planning Commission.

(Motion with Findings on Page 17)

#### STAFF RECOMMENDATION

**APPROVE** 

APPROVE WITH CONDITIONS

**DENY** 

#### POSSIBLE MOTION FOR REGULATORY ZONE AMENDMENT

I move that after giving reasoned consideration to the information contained in the staff report and information received during the public hearing, the Washoe County Planning Commission recommends adoption of the proposed Regulatory Zone Amendment having made all of the following findings in accordance with Washoe County Code Section 110.821.15. I further move to certify the resolution and the proposed Regulatory Zone Amendments in WRZA18-0005 as set forth in this staff report for submission to the Washoe County Board of County Commissioners and authorize the chair to sign the resolution on behalf of the Planning Commission.

(Motion with Findings on Pages 17 and 18)

#### **Staff Report Contents**

Explanation of a Master Plan Amendment	3
Explanation and Processing of a Regulatory Zone Amendment	4
Existing and Proposed Regulatory Zone Maps	7
Analysis	9
Background and Current Conditions	9
Compatible Land Uses	9
West Truckee Meadows/Verdi Township Citizen Advisory Board (CAB)	12
Agency Comments	12
Public Notice for Master Plan Amendment	13
Public Notice for Regulatory Zone Amendment	13
Staff Comment on Required Master Plan Amendment Findings	13
Staff Comment on Required Regulatory Zone Amendment Findings	16

Staff Recommendation for Master Plan Amendment	17
Motion for Master Plan Amendment	17
Staff Recommendation for Regulatory Zone Amendment	17
Motion for Regulatory Zone Amendment	17
Appeal Process	18

#### **Exhibit Contents**

MPA Resolution	Exhibit A
RZA Resolution	Exhibit E
CAB Minutes	Exhibit C
Applicant Verdi Policy Memo	Exhibit D
Engineering Policy Memo V.28.3	Exhibit E
Water Rights Policy Memo V.28.3	Exhibit F
Applicant Statement for MPA/RZA	Exhibit G
Application	Exhibit H

#### **Explanation of a Master Plan Amendment**

The purpose of a Master Plan Amendment application is to provide a method of review for requests to amend the Master Plan.

The Master Plan guides growth and development in the unincorporated areas of Washoe County, and consists of three volumes. By establishing goals and implementing those goals through policies and action programs, the Master Plan addresses issues and concerns both countywide and within each community. Master Plan amendments ensure that the Master Plan remains timely, dynamic, and responsive to community values. The Washoe County Master Plan can be accessed on the Washoe County website at http://www/washoecounty.us, select Departments, Planning and Building, then Planning Documents (Master Plan, Regulatory Zone) - or it may be obtained at the front desk of the Washoe County Planning and Building Division.

<u>Volume One</u> of the Master Plan outlines six countywide priorities through the year 2025. These priorities are known as Elements and each is summarized below. The Land Use and Transportation Element, in particular, plays a vital role in the analysis of a Master Plan Amendment.

- <u>Population Element.</u> Projections of population, housing characteristics, trends in employment, and income and land use information for the County.
- <u>Conservation Element.</u> Information, policies and action programs, and maps necessary for protection and utilization of cultural and scenic, land, water, air and other resources.
- <u>Land Use and Transportation Element.</u> Information, policies and action programs, and maps defining the County's vision for development and related transportation facilities needed for the forecasted growth, and protection and utilization of resources.

- <u>Public Services and Facilities Element.</u> Information, policies and action programs, and maps for provision of necessary services and facilities (i.e. water, sewer, general government and public safety facilities, libraries, parks, etc.) to serve the land use and transportation system envisioned by the County.
- <u>Housing Element.</u> Information, policies and action programs, and maps necessary to provide guidance to the County in addressing present and future housing needs.
- Open Space and Natural Resource Management Plan Element. Information, policies and action programs, and maps providing the necessary framework for the management of natural resources and open spaces.

<u>Volume Two</u> of the Master Plan consists of 13 Area Plans, which provide detailed policies and action programs for local communities in unincorporated Washoe County relating to conservation, land use and transportation, public services and facilities information, and maps.

<u>Volume Three</u> of the Master Plan houses Specific Plans, Joint Plans and Community Plans that have been adopted by the Washoe County Board of County Commissioners. These plans provide specific guiding principles for various districts throughout unincorporated Washoe County.

Requests to amend the Master Plan may affect text and/or maps within one of the six Elements, one of the 13 Area Plans, or one of the Specific Plans, Joint Plans or Community Plans. Master Plan Amendments require a change to the Master Plan and are processed in accordance with Washoe County Chapter 110 (Development Code), Article 820, Amendment of Master Plan.

When adopting a Master Plan amendment, the Planning Commission must make at least three of the five findings as set forth in Washoe County Code (WCC) Section 110.820.15(d). If a military installation is required to be noticed, then an additional finding of fact pursuant to WCC Section 110.820.15(d)(6) is required. If there are findings relating to Master Plan amendments contained in the Area Plan in which the subject property is located, then the Planning Commission must also make all of those findings. A recommendation to adopt the Master Plan amendment requires an affirmative vote of at least 2/3's of the Planning Commission's total membership.

If approved by the Planning Commission, it will then need to be approved by the Washoe County Board of County Commissioners. After which it will then require conformance review with Truckee Meadows Regional Planning Commission.

#### **Explanation and Processing of a Regulatory Zone Amendment**

The purpose of a Regulatory Zone Amendment (RZA) is to provide a method for amending the Regulatory Zone Maps of Washoe County. The Regulatory Zone Maps depict the Regulatory Zones (i.e. zoning) adopted for each property within the unincorporated area of Washoe County. The Regulatory Zones establish the uses and development standards applied to each property.

Regulatory zones are designed to implement and be consistent with the Master Plan by ensuring that the stability and character of the community will be preserved for those who live and work in the unincorporated areas of the County. A regulatory zone cannot be changed if it conflicts with the objectives or policies of the Master Plan, including area plans that further define policies for specific communities. The Master Plan is the blueprint for development within the unincorporated County. Pursuant to NRS 278, any action of the County relating to zoning must conform to the Washoe County Master Plan.

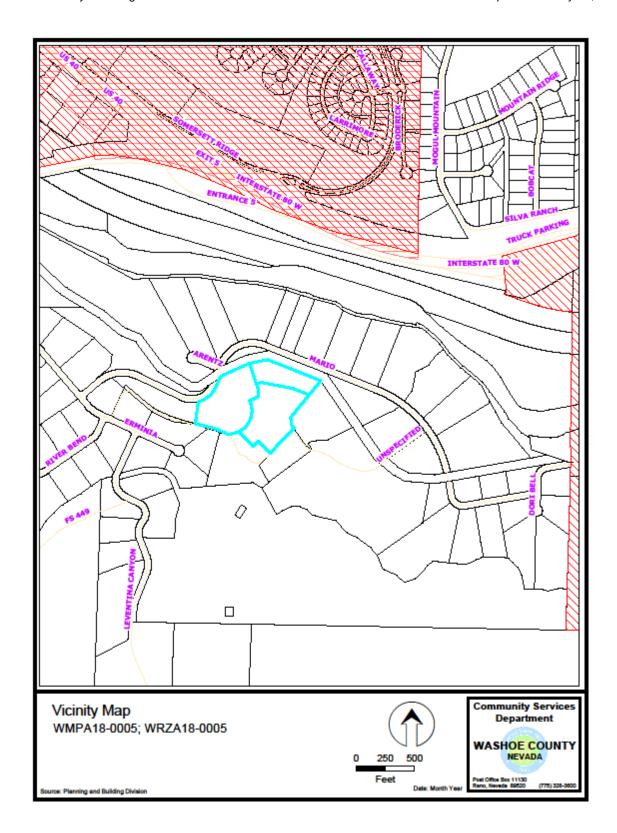
Evaluation of the proposed Regulatory Zone Amendment involves review for compliance with countywide policies found in Volume One of the Washoe County Master Plan and applicable

area plan policies found in Volume Two of the Washoe County Master Plan. If the subject parcel(s) is within a Specific Plan, Joint Plan or Community Plan found in Volume Three of the Master Plan, then supplemental review shall be required to ensure compliance with the applicable plan. Additionally, the analysis includes review of the proposed amendment against the findings found in Washoe County Code Chapter 110, Article 821, *Amendment of Regulatory Zone*, and any findings as set forth in the appropriate Area Plan.

Requests to change a regulatory zone affecting a parcel of land or a portion of a parcel are processed under Article 821, *Amendment of Regulatory Zone*. Rezoning or reclassification of a lot or parcel from one Regulatory Zone to another requires affirmative action by both the Planning Commission and the Board of County Commissioners.

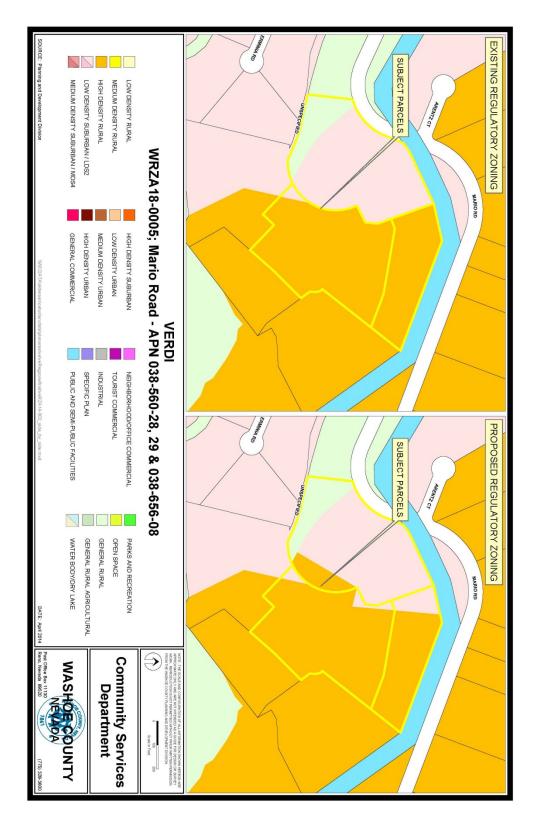
The Planning Commission may deny a Regulatory Zone Amendment or it may recommend approval or modification of an amendment to the Washoe County Board of County Commissioners. Upon an affirmative recommendation by the Planning Commission, the Board is required to hold a public hearing which must be noticed pursuant to Washoe County Code Section 110.821.20. Final action is taken by the Board who may adopt, adopt with modifications, or deny the proposed amendment.

If approved by the Planning Commission, it will then need to be approved by the Washoe County Board of County Commissioners. After which it will then require conformance review with Truckee Meadows Regional Planning Commission.

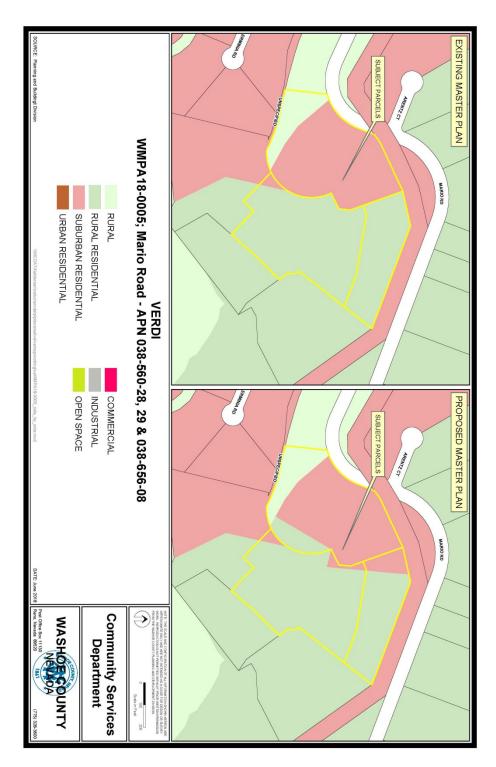


**Vicinity Map** 

**MARIO ROAD** 



**Existing and Proposed Regulatory Zone Maps** 



Side by Side Comparison
Proposed Master Plan Map & Existing Master Plan Map

#### **Analysis**

#### **Background and Current Conditions**

There are three parcels involved with the proposed application, two are currently vacant, and one is occupied with a dwelling and associated accessory structures. The property is located on the south side of Mario Road, east of Arentz Court. A Truckee Meadows Water Authority (TMWA) ditch borders the property to the north. There are slopes over 30 percent along the south of the property. APN: 038-656-08 has regulatory zones of Low Density Suburban (82%) and General Rural (18%), with the General Rural portion being on the area with slopes over 30 percent. APN: 038-560-29 is currently zoned High Density Rural. APN: 038-560-28 has a regulatory zone of High Density Rural (98%) and Low Density Suburban (2%). Surrounding these properties are residential properties with regulatory zones of High Density Rural (HDR) to the north and east, and residential properties with regulatory zones of Low Density Suburban (LDS) to the west and south west.

All Master Plan categories for this amendment application are already present in the area; it does not alter the allowed uses. Additionally, the Regulatory Zone Amendment does not introduce any new regulatory zones to the area, the requested regulatory zones already exist, and the amendment is only requesting the swapping of two similarly sized areas. The applicant claims that the primary reason for the application is to allow for a more rational, sensible lot layout. The justification that is being made regarding a rational and sensible lot layout is that without the amendment, the layout is more complicated and irregular; resulting in oddly shaped lots, utility layouts, and increased road and driveway lengths. The primary benefit of the change is that it will allow the applicant for regular-shaped smaller lots to be placed at the northwest corner of the site, which in turn allows for larger lots to be placed at the southwest corner.

#### **Compatible Land Uses**

In determining compatibility with surrounding land uses, staff reviewed the Land Use Compatibility Matrix with the proposed Regulatory Zone. The compatibility matrix is found in the Land Use and Transportation Element in Volume One of the Washoe County Master Plan. The compatibility between the proposed and existing adjacent regulatory zones is captured in the table below.

## Compatibility Rating of Proposed Regulatory Zone with Existing Regulatory Zones on Adjacent Parcels

Proposed	Existing	
Regulatory	Adjacent Regulatory Zone	Compatibility
Zone		Rating
High Density	Low Density Suburban	High
Rural (HDR)	(LDS)	
	General Rural (GR)	Medium
Low Density	High Density Rural (HDR)	High
Suburban	General Rural (GR)	Medium
(LDS)		

High Compatibility: Little or no screening or buffering necessary.Medium Compatibility: Some screening and buffering necessary.Low Compatibility: Significant screening and buffering necessary

Master Plan Amendment Case Number WMPA18-0005; Regulatory Zone Amendment Case Number WRZA18-0005 Page 9 of 18 There will be no need for additional screening or buffering on these properties.

#### **Change of Conditions**

The applicant is proposing to do a "swap" of the existing regulatory zones and Master Plan categories; swapping the existing 0.49 acres of Low Density Suburban (LDS) to High Density Rural (HDR) regulatory zone, and swapping the existing Rural Residential (RR) master plan category with the Suburban Residential (SR) category. The site will allow for eleven (11) residential lots and according to the applicant, will not result in any additional density or intensification of the property but will allow for a more logical site layout for future development of the properties. The LDS regulatory zone allows for one (1) dwelling unit per acre, and the HDR regulatory zone allows for one (1) dwelling unit per 2.5 acres.

#### Consistency with Master Plan and Regulatory Zone Map

Master Plan Amendments and Regulatory Zone Amendments are to be reviewed for consistency with applicable policies and action plans of the Washoe County Master Plan. The following Master Plan goals and policies are applicable to the proposed amendment requests.

The proposed Master Plan designations and Regulatory Zones currently exist, they are merely being swapped, 0.49 acres for 0.49 acres.

#### **Desired Pattern of Growth**

The proposed amendment promotes the desired pattern for the orderly physical growth of the County by allowing development to take place in a more desirable layout. The surrounding land uses are residential. This amendment will replicate the existing pattern of growth within this area.

#### **Availability of Facilities**

No additional facilities are required to provide adequate transportation, recreation, utility, and other facilities to accommodate the uses and densities proposed by this amendment, as the allowable total number of dwelling units is not proposed to increase. All lots will be on domestic well and septic at the time of development. Washoe County Health District did not provide details or conditions regarding well and septic at this time.

#### Verdi Area Plan Assessment

Master Plan Amendments and Regulatory Zone Amendments are required to be reviewed for compliance with applicable goals and policies of the Verdi Area Plan, which is a part of the Washoe County Master Plan. The proposed Master Plan Amendment and Regulatory Zone Amendment are in keeping with the Verdi Area Plan,

**Goal Eleven:** The pattern of land use designations in the Verdi Area Plan will implement and preserve the community character described in the Character Statement.

**V.11.6** Staff will review any proposed Master Plan Amendment against the findings identified in the Plan Maintenance section of this plan and make a recommendation to the Planning Commission. At a minimum, the Planning Commission must make each of these findings in order to recommend approval of the amendment to the Board of County Commissioners.

<u>Staff Comment</u>: The Master Plan designations and regulatory zones currently exist in this area, and exist on these parcels. The findings outlined by the Master Plan refer to Policy V.28.3 and the six (6) findings associated with that policy. These findings, with staff comment, can be found on pages 15-16 of the staff report.

Staff Report Date: July 12, 2018

- **V.28.1** In order for the Washoe County Planning Commission to recommend the approval of any amendment to the Verdi Area Plan, the following findings must be made:
  - **a**. The amendment will further implement and preserve the Vision and Character Statement.
  - **b**. The amendment conforms to all applicable policies of the Verdi Area Plan and the Washoe County Master Plan.
  - **c**. The amendment will not conflict with the public's health, safety or welfare.

<u>Staff Comment</u>: The amendment is consistent with the Master Plan, and the Character of Verdi. A number of agencies have reviewed the application with no recommendation of denial. Staff has not received any comments back based on health, safety, or welfare. The findings outlined by the Master Plan, with staff comment can be found on page 15 of the staff report.

- **V.28.3** In order for the Washoe County Planning Commission to recommend approval of any amendment involving a change of land use, the following findings must be made:
  - **a**. Sufficient infrastructure and resource capacity exists to accommodate the proposed change and all other planned and existing land use within the Verdi planning area, as determined by the Washoe County Department of Water Resources and Community Development staff;
  - **b**. The proposed change has been evaluated by the Washoe County Department of Water Resources and found consistent with all existing (or concurrently updated) water and wastewater resources and facilities plan provisions. The Department of Water Resources may waive this finding for proposals that are determined to have minimal impacts;
  - **c**. A traffic analysis has been conducted that clearly identifies the impact to the adopted level of service within the Verdi planning area and the improvements likely to be required to maintain/achieve the adopted level of service. This finding may be waived by the Department of Public Works for projects that are determined to have minimal impacts. The Department of Public Works may request any information it deems necessary to make this determination;
  - **d**. If the proposed change will result in a drop below the established policy level of service (as established by Washoe County) for existing transportation facilities, the necessary improvements required to maintain the established level of service will be constructed concurrently with any project; OR, the necessary improvements are scheduled for construction in either the Washoe County Capital Improvements Program or the short range (i.e. 5- year) Regional Transportation Improvement Program (TIP);
  - **e**. If roadways impacted by the proposed change are currently operating below adopted levels of service, the proposed change will not require infrastructure improvements beyond those already scheduled in either the Washoe County Capital Improvements Program or the short range (i.e. 5-year) Regional Transportation Improvement Program (TIP); and,

**f**. For amendments that propose new or intensified commercial land use, the scale of the intended use has been shown to be community serving and local in nature.

<u>Staff Comment</u>: Washoe County Development Code Section 110.106.10 Master Plan Categories describes the Rural Residential (RR) category as being intended for larger lot residential uses, small scale agricultural uses, natural resource conservation, and rural commerce. While the Suburban Residential (SR) category is intended primarily for residential uses of low to medium densities. The findings outlined by the Master Plan, with staff comment can be found on page 15-16 of the staff report.

#### **Development Suitability within the Verdi Area Plan**

According to the development suitability map in the Verdi Area Plan, the property is identified as most suitable, with the exception of a small area on the largest parcel (APN: 038-656-08) which shows slopes greater than 30% and slopes greater than 15% to the south of the property. These identified areas are currently zoned General Rural (GR).

#### West Truckee Meadows/Verdi Township Citizen Advisory Board (CAB)

NRS 278.210(2) and WCC Section 110.820.20 require a neighborhood meeting for any proposed Master Plan amendment. The proposed amendment was submitted to the West Truckee Meadows/Verdi Township Citizen Advisory Board (CAB) and was discussed during the June 18, 2018 meeting. The minutes of the meeting are attached.

The minutes from the June 18, 2018 CAB meeting reflect the following comments and concerns:

- If the Master Plan Amendment and Regulatory Zone Amendment are an effort to increase density.
- Road and utility layouts, as well as lot layouts.
- Meeting notice
- Further discretionary review at time of subdivision.

Additionally, the Verdi Area Plan requires the following:

**V.27.3** Applicants required to present their items to the Citizen Advisory Board (CAB) must submit a statement to staff regarding how the final proposal responds to the community input received at the CAB.

Staff Comment: The applicant provided the required memo which is included as Exhibit D.

#### **Agency Comments**

The proposed amendment was submitted to the following agencies for review and comment.

- Washoe County Community Services Department
  - Planning and Building
  - GIS
  - Parks and Open Space
  - Water Rights Manager
  - Engineering and Capital Projects
  - Land Development

- Sewer
- Street Naming
- Traffic
- Washoe County Sheriff's Department
- Truckee Meadows Fire Protection
- Washoe County Health District
  - Air Quality Division
  - Environmental Health Division
  - Emergency Medical Services Program
- Regional Transportation Commission
- Washoe-Storey Conservation District

Staff received no comments or concerns from any of the reviewing agencies regarding the proposed Master Plan Amendment and Regulatory Zone Amendment.

#### **Public Notice for Master Plan Amendment**

Notice for Master Plan Amendments must be given in accordance with the provisions of Nevada Revised Statutes 278.210(1), as amended and WCC Section 110.820.23. Notice was provided in a newspaper of general circulation within Washoe County at least 10 days before the public hearing date. A legal ad was placed with the Reno Gazette Journal for July 27, 2018.

#### <u>Public Notice for Regulatory Zone Amendment</u>

Notice for Regulatory Zone amendments must be given in accordance with the provisions of Nevada Revised Statutes 278.260, as amended, and WCC Section 110.821.20.

Owners of all real property to be noticed are owners identified on the latest County Assessor's ownership maps and records. Such notice is complied with when notice is sent to the last known addresses of such real property owners as identified in the latest County Assessor's records. Any person who attends the public hearing is considered to be legally noticed unless those persons can provide evidence that they were not notified according to the provisions of WCC Section 110.821.20.

A minimum of 30 property owners within 750 feet of the area to which the proposed amendment pertains must be noticed by mail at least 10 days before the public hearing date. Notice must also be given in a newspaper of general circulation within Washoe County at least 10 days before the public hearing date.

Noticing for this proposal: Thirty Five (35) property owners within 900 feet of the subject parcel(s) were noticed by mail not less than 10 days before the public hearing.

#### **Staff Comment on Required Master Plan Amendment Findings**

WCC Section 110.820.15(d) requires the Planning Commission to make at least three of the six findings of fact to recommend approval of the amendments to the Washoe County Board of County Commissioners. The following findings and staff comments on each finding are presented for the Planning Commission's consideration:

- 1. <u>Consistency with Master Plan.</u> The proposed amendment is in substantial compliance with the policies and action programs of the Master Plan.
  - <u>Staff Comment</u>: The proposed amendment does not conflict with the policies and action programs of the Master Plan as detailed in this staff report.
- 2. <u>Compatible Land Uses.</u> The proposed amendment will provide for land uses compatible with (existing or planned) adjacent land uses, and will not adversely impact the public health, safety or welfare.
  - <u>Staff Comment</u>: The proposed amendment reconfigures the lines of the Master Plan designations, but does not result in a shift from the existing designation, or an increase in designations. The proposed amendment will not result in a conflict with the public's health, safety or welfare.
- Response to Change Conditions. The proposed amendment responds to changed conditions or further studies that have occurred since the plan was adopted by the Board of County Commissioners, and the requested amendment represents a more desirable utilization of land.
  - <u>Staff Comment</u>: The proposed amendment responds to changed conditions, the applicant is requesting these amendments to allow for a central roadway for lots to access instead of accessing Mario road directly.
- 4. <u>Availability of Facilities.</u> There are or are planned to be adequate transportation, recreation, utility, and other facilities to accommodate the uses and densities permitted by the proposed Master Plan designation.
  - <u>Staff Comment</u>: There are adequate transportation, recreation, utility, and other facilities to accommodate the uses and densities permitted by the proposed Master Plan Designation.
- 5. <u>Desired Pattern of Growth.</u> The proposed amendment will promote the desired pattern for the orderly physical growth of the County and guides development of the County based on the projected population growth with the least amount of natural resource impairment and the efficient expenditure of funds for public services.
  - <u>Staff Comment</u>: The proposed amendment promotes the desired pattern for the orderly physical growth of the County by allowing development to take place on more suitable areas.

Further, the Verdi Area Plan includes the following applicable policy:

- **V.28.1** In order for the Washoe County Planning Commission to recommend the approval of any amendment to the Verdi Area Plan, the following findings must be made:
- **a**. The amendment will further implement and preserve the Vision and Character Statement.
- <u>Staff Comment</u>: The amendment is providing a swap of designations on 0.49 acres. There is no increased density, and the proposal is allowing for development of the north side of the properties, allowing for development to leave the existing open space to the south undisturbed.
- **b**. The amendment conforms to all applicable policies of the Verdi Area Plan and the Washoe County Master Plan.
- <u>Staff Comment</u>: The proposed application conforms to the Verdi Area Plan and Washoe County Master Plan.
- c. The amendment will not conflict with the public's health, safety or welfare.

<u>Staff Comment</u>: The proposed amendment does not conflict with the public's health, safety, or welfare.

- **V.28.3** In order for the Washoe County Planning Commission to recommend approval of any amendment involving a change of land use, the following findings must be made:
- <u>Staff Comment</u>: Washoe County Development Code Section 110.106.10 Master Plan Categories describes the Rural Residential (RR) category as being intended for larger lot residential uses, small scale agricultural uses, natural resource conservation, and rural commerce. While the Suburban Residential (SR) category is intended primarily for residential uses of low to medium densities. Engineering and Capital Projects and the Washoe County Water Rights Manager have addressed the following findings. (Exhibit E)
- **a.** Sufficient infrastructure and resource capacity exists to accommodate the proposed change and all other planned and existing land use within the Verdi planning area, as determined by the Washoe County Department of Water Resources and Community Development staff;
- <u>Staff Comment</u>: The Washoe County Water Rights Manager reviewed these findings and concluded that the proposed amendments do not increase or intensify water resource demand to said parcel.
- **b**. The proposed change has been evaluated by the Washoe County Department of Water Resources and found consistent with all existing (or concurrently updated) water and wastewater resources and facilities plan provisions. The Department of Water Resources may waive this finding for proposals that are determined to have minimal impacts;
- <u>Staff Comment</u>. The Washoe County Water Rights Manager has reviewed these findings and determined that this finding can be waived. (Exhibit F)
- **c**. A traffic analysis has been conducted that clearly identifies the impact to the adopted level of service within the Verdi planning area and the improvements likely to be required to maintain/achieve the adopted level of service. This finding may be waived by the Department of Public Works for projects that are determined to have minimal impacts. The Department of Public Works may request any information it deems necessary to make this determination;
- <u>Staff Comment</u>: There is no increase in development potential or density, and will be no additional traffic impacts beyond the existing zoning. Washoe County traffic is waiving the traffic analysis.
- **d.** If the proposed change will result in a drop below the established policy level of service (as established by Washoe County) for existing transportation facilities, the necessary improvements required to maintain the established level of service will be constructed concurrently with any project; OR, the necessary improvements are scheduled for construction in either the Washoe County Capital Improvements Program or the short range (i.e. 5- year) Regional Transportation Improvement Program (TIP);
- <u>Staff Comment</u>: The amendments proposed do not impact the adopted level of service in the for the existing transportation facilities in Verdi planning area.
- **e**. If roadways impacted by the proposed change are currently operating below adopted levels of service, the proposed change will not require infrastructure improvements beyond those already scheduled in either the Washoe County Capital Improvements Program or the short range (i.e. 5-year) Regional Transportation Improvement Program (TIP); and,
- <u>Staff Comment</u>: The amendments proposed do not impact the adopted level of service in the Verdi planning area beyond what the existing zoning allows.

**f**. For amendments that propose new or intensified commercial land use, the scale of the intended use has been shown to be community serving and local in nature.

<u>Staff Comment</u>: No commercial land uses are being proposed.

#### **Staff Comment on Required Regulatory Zone Amendment Findings**

WCC Section 110.821.15 requires that all of the following findings be made to the satisfaction of the Washoe County Planning Commission before recommending adoption to the Board of County Commissioners. Staff has completed an analysis of the Regulatory Zone Amendment application and has determined that the proposal is in compliance with the required findings as follows.

- 1. The proposed amendment is in substantial compliance with the policies and action programs of the Master Plan and the Regulatory Zone Map.
  - <u>Staff Comment:</u> After a thorough review, the proposed amendment is in compliance with the policies and action programs of the Master Plan.
- The proposed amendment will provide for land uses compatible with (existing or planned) adjacent land uses, and will not adversely impact the public health, safety or welfare.
  - <u>Staff Comment:</u> The proposed amendment creates a regulatory zone that is compatible with adjacent regulatory zones and existing uses. The proposed amendment will not result in a conflict with the public's health, safety or welfare.
- 3. The proposed amendment responds to changed conditions or further studies that have occurred since the plan was adopted by the Board of County Commissioners, and the requested amendment represents a more desirable utilization of land.
  - <u>Staff Comment:</u> The proposed amendment responds to changed conditions, the applicant is requesting these amendments to allow for a central roadway for lots to access instead of accessing Mario road directly.
- 4. There are or are planned to be adequate transportation, recreation, utility, and other facilities to accommodate the uses and densities permitted by the proposed amendment.
  - <u>Staff Comment:</u> The number of dwellings allowed by the proposed Master Plan and Zoning Amendments will not increase the number that is currently allowed.
- 5. The proposed amendment will not adversely affect the implementation of the policies and action programs of the Washoe County Master Plan.
  - <u>Staff Comment:</u> The proposed amendment will not impact the implementation of the policies and action programs of the Washoe County Master Plan.
- 6. The proposed amendment will promote the desired pattern for the orderly physical growth of the County and guides development of the County based on the projected population growth with the least amount of natural resource impairment and the efficient expenditure of funds for public services.
  - <u>Staff Comment:</u> The proposed amendment will promote the desired pattern for the orderly physical growth of the County and guides development of the County by placing access on a centralized road.

#### **Staff Recommendation for Master Plan Amendment**

It is recommended that the Washoe County Planning Commission adopt the resolution contained at Exhibit A of this staff report to amend the Master Plan as set forth in Master Plan Amendment Case Number WMPA18-0005. It is further recommended that the Planning Commission forward the Master Plan Amendments to the Washoe County Board of County Commissioners for their consideration of adoption. The following motion is provided for your consideration:

#### **Motion for Master Plan Amendment**

I move that, after giving reasoned consideration to the information contained in the staff report and information received during the public hearing, the Washoe County Planning Commission adopt the resolution contained at Exhibit A of this staff report to amend the Master Plan as set forth in Master Plan Amendment Case Number WMPA18-0005 having made the following five findings in accordance with Washoe County Code Section 110.820.15(d). I further move to certify the resolution and the proposed Master Plan Amendment in WMPA18-0005 as set forth in this staff report for submission to the Washoe County Board of County Commissioners and authorize the chair to sign the resolution on behalf of the Planning Commission.

- 1. <u>Consistency with Master Plan.</u> The proposed amendment is in substantial compliance with the policies and action programs of the Master Plan.
- 2. <u>Compatible Land Uses.</u> The proposed amendment will provide for land uses compatible with (existing or planned) adjacent land uses, and will not adversely impact the public health, safety or welfare.
- Response to Change Conditions. The proposed amendment responds to changed conditions or further studies that have occurred since the plan was adopted by the Board of County Commissioners, and the requested amendment represents a more desirable utilization of land.
- 4. <u>Availability of Facilities.</u> There are or are planned to be adequate transportation, recreation, utility, and other facilities to accommodate the uses and densities permitted by the proposed Master Plan designation.
- 5. <u>Desired Pattern of Growth.</u> The proposed amendment will promote the desired pattern for the orderly physical growth of the County and guides development of the County based on the projected population growth with the least amount of natural resource impairment and the efficient expenditure of funds for public services.

#### **Staff Recommendation for Regulatory Zone Amendment**

Those agencies which reviewed the application provided no comments on the proposed amendment. Therefore, after a thorough analysis and review, it is recommended that the proposed Regulatory Zone Amendment be recommended for adoption to the Board of County Commissioners. The following motion is provided for your consideration:

#### **Motion for Regulatory Zone Amendment**

I move that after giving reasoned consideration to the information contained in the staff report and information received during the public hearing, the Washoe County Planning Commission recommends adoption of the proposed Regulatory Zone Amendment having made all of the following findings in accordance with Washoe County Code Section 110.821.15. I further move to certify the resolution and the proposed Regulatory Zone Amendments in WRZA18-0005 as set forth in this staff report for submission to the Washoe County Board of County

Commissioners and authorize the chair to sign the resolution on behalf of the Planning Commission.

- 1. The proposed amendment is in substantial compliance with the policies and action programs of the Master Plan and the Regulatory Zone Map.
- 2. The proposed amendment will provide for land uses compatible with (existing or planned) adjacent land uses, and will not adversely impact the public health, safety or welfare.
- 3. The proposed amendment responds to changed conditions or further studies that have occurred since the plan was adopted by the Board of County Commissioners, and the requested amendment represents a more desirable utilization of land.
- 4. There are or are planned to be adequate transportation, recreation, utility, and other facilities to accommodate the uses and densities permitted by the proposed amendment.
- 5. The proposed amendment will not adversely affect the implementation of the policies and action programs of the Washoe County Master Plan.
- 6. The proposed amendment will promote the desired pattern for the orderly physical growth of the County and guides development of the County based on the projected population growth with the least amount of natural resource impairment and the efficient expenditure of funds for public services.

#### **Appeal Process**

Planning Commission action will be effective 10 calendar days after the written decision is filed with the Secretary to the Planning Commission and mailed to the original applicant, unless the action is appealed to the Washoe County Board of County Commissioners, in which case the outcome of the appeal shall be determined by the Washoe County Board of County Commissioners. Any appeal must be filed in writing with the Planning and Building Division within 10 calendar days from the date the written decision is filed with the Secretary to the Planning Commission and mailed to the original applicant.

Applicant/Consultant: Rubicon Design Group

1610 Montclair Avenue

Reno, NV 89523

Property Owner: Wei Yang

14920 Chateau Avenue

Reno, NV 89511



#### RESOLUTION OF THE WASHOE COUNTY PLANNING COMMISSION

#### ADOPTING AMENDMENTS TO THE WASHOE COUNTY MASTER PLAN, VERDI AREA PLAN, MASTER PLAN MAP (WMPA18-0005), AND RECOMMENDING ITS ADOPTION TO THE BOARD OF COUNTY COMMISSIONERS

#### Resolution Number 18-19

Whereas, Master Plan Amendment Case Number WMPA18-0005 came before the Washoe County Planning Commission for a duly noticed public hearing on August 7, 2018; and

Whereas, the Washoe County Planning Commission heard public comment and input from both staff and the public regarding the proposed master plan amendments; and

Whereas, the Washoe County Planning Commission gave reasoned consideration to the information it received regarding the proposed master plan amendments;

Whereas, the Washoe County Planning Commission has made the following findings necessary to support adoption of the proposed Master Plan Amendment Case Number WMPA18-0005, as set forth in NRS chapter 278 and Washoe County Code Chapter 110 (Development Code), Article 820:

#### Washoe County Code Section 110.820.15 (d) Master Plan Amendment Findings

- 1. <u>Consistency with Master Plan.</u> The proposed amendment is in substantial compliance with the policies and action programs of the Master Plan.
- 2. <u>Compatible Land Uses.</u> The proposed amendment will provide for land uses compatible with (existing or planned) adjacent land uses, and will not adversely impact the public health, safety or welfare.
- 3. Response to Change Conditions. The proposed amendment responds to changed conditions or further studies that have occurred since the plan was adopted by the Board of County Commissioners, and the requested amendment represents a more desirable utilization of land.
- 4. <u>Availability of Facilities.</u> There are or are planned to be adequate transportation, recreation, utility, and other facilities to accommodate the uses and densities permitted by the proposed Master Plan designation.
- 5. <u>Desired Pattern of Growth.</u> The proposed amendment will promote the desired pattern for the orderly physical growth of the County and guides development of the County based on the projected population growth with the least amount of natural resource impairment and the efficient expenditure of funds for public services.

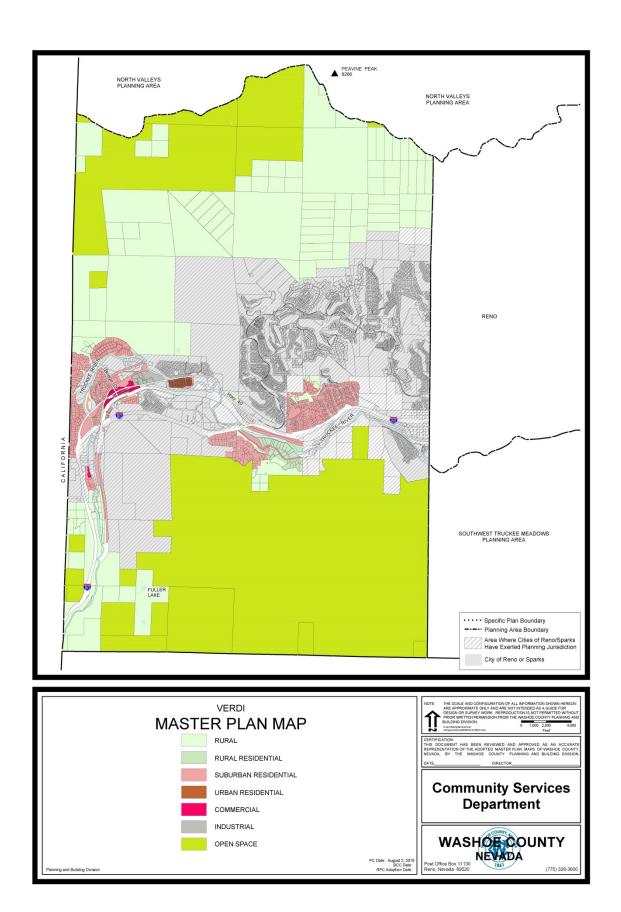
Now, therefore, be it resolved that pursuant to NRS 278.210(3):

Attachment: Exhibit A – Verdi Area Plan Master Plan Map

- (1) Subject to approval by the Washoe County Board of County Commissioners and a finding of conformance with the Truckee Meadows Regional Plan, the Washoe County Planning Commission does hereby adopt Master Plan Amendment Case Number WMPA18-0005, comprised of the map as included at Exhibit A to this resolution, descriptive matter and other matter intended to constitute the amendments as submitted at the public hearing noted above; and.
- (2) To the extent allowed by law, this approval is subject to the conditions adopted by the Planning Commission at the public hearing noted above.

A certified copy of this resolution shall be submitted to the Board of County Commissioners and any appropriate reviewing agencies in accordance with NRS 278.220.

ADOPTED on August 7, 2018	
	WASHOE COUNTY PLANNING COMMISSION
ATTEST:	
Trevor Lloyd, Secretary	Sarah Chvilicek, Chair





#### RESOLUTION OF THE WASHOE COUNTY PLANNING COMMISSION

## RECOMMENDING ADOPTION OF REGULATORY ZONE AMENDMENT CASE NUMBER WRZA18-0005 AND THE AMENDED VERDI REGULATORY ZONE MAP

Resolution Number 18-20

Whereas Regulatory Zone Amendment Case Number WRZA18-0005, came before the Washoe County Planning Commission for a duly noticed public hearing on August 7, 2018; and

Whereas the Washoe County Planning Commission heard public comment and input from staff regarding the proposed Regulatory Zone Amendment; and

Whereas the Washoe County Planning Commission has given reasoned consideration to the information it has received regarding the proposed Regulatory Zone Amendment; and

Whereas the Washoe County Planning Commission has made the findings necessary to support adoption of this proposed Regulatory Zone Amendment as set forth in NRS Chapter 278 and Washoe County Code Chapter 110, Article 821, Amendment of Regulatory Zone;

Whereas the proposed Regulatory Zone Amendment shall be recommended for adoption pending adoption of the accompanying proposed Master Plan Amendment (WMPA18-0005) by the Washoe County Board of County Commissioners and a finding of conformance by the Truckee Meadows Regional Planning Commission; and

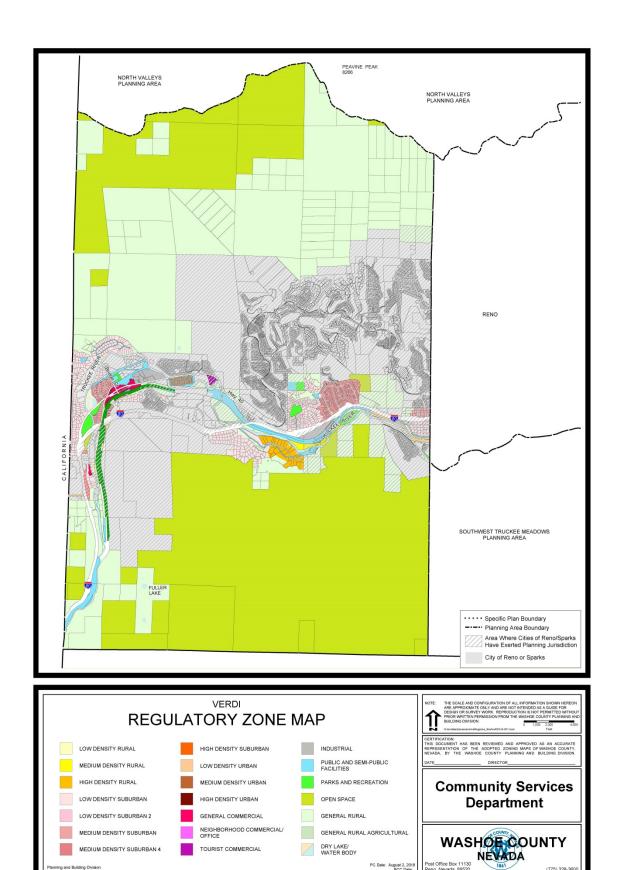
Whereas, pursuant to Washoe County Code Section 110.821.15(d), in making this recommendation, the Washoe County Planning Commission finds that this proposed Regulatory Zone Amendment:

- 1. <u>Consistency with Master Plan.</u> The proposed amendment is in substantial compliance with the policies and action programs of the Master Plan;
- 2. <u>Compatible Land Uses.</u> The proposed amendment will provide for land uses compatible with (existing or planned) adjacent land uses, and will not adversely impact the public health, safety or welfare;
- 3. Response to Change Conditions; more desirable use. The proposed amendment responds to changed conditions or further studies that have occurred since the plan was adopted by the Board of County Commissioners, and the requested amendment represents a more desirable utilization of land;
- 4. <u>Availability of Facilities.</u> There are or are planned to be adequate transportation, recreation, utility, and other facilities to accommodate the uses and densities permitted by the proposed amendment;

- 5. <u>No Adverse Effects.</u> The proposed amendment will not adversely effect the implementation of the policies and action programs of the Washoe County Master Plan.
- 6. <u>Desired Pattern of Growth.</u> The proposed amendment will promote the desired pattern for the orderly physical growth of the County and guides development of the County based on the projected population growth with the least amount of natural resource impairment and the efficient expenditure of funds for public services; and
- 7. Effect on a Military Installation When a Military Installation is Required to be Noticed. The proposed amendment will not affect the location, purpose and mission of a military installation.

Now, therefore, be it resolved that the Washoe County Planning Commission does hereby recommend adoption of Regulatory Zone Amendment Case Number WRZA18-0005 and the amended Verdi Regulatory Zone Map included as Exhibit A to this resolution to the Washoe County Board of County Commissioners.

ADOPTED on August 7, 2018	
	WASHOE COUNTY PLANNING COMMISSION
ATTEST:	
Trevor Lloyd, Secretary	Sarah Chvilicek, Chair
Attachment: Exhibit A – Verdi Regulato	ory Zone Map





#### West Truckee Canyon/Verdi Citizens Advisory Board

#### **MEMORANDUM**

Date: June 19, 2018

To: Chris Bronczyk, Washoe County Planner

Re: Master Plan Amendment Case Number WMPA18-0005 (Mario Road MPA and RZA) and Regulatory

Zone Amendment Case Number WRZA18-0005 (Mario Road RZA)

From: Misty Moga, Recording Secretary

The following is an excerpt from the West Truckee Meadows/Verdi Citizen Advisory Board on June 18, 2018.

**7. DEVELOPMENT PROJECTS** – The project description is provided below with links to the application. **7.A. Master Plan Amendment Case Number WMPA18-0005 (Mario Road MPA and RZA)** – Request for community feedback, discussion and possible action to forward community and Citizen Advisory Board comments to Washoe County staff on a request to adjustment the boundaries on existing RR and SR designations, and the existing HDR and LDS zones to allow for a more rational housing lot layout. This proposal does not increase the number of potential lots.

AND

Regulatory Zone Amendment Case Number WRZA18-0005 (Mario Road RZA) — Request for community feedback, discussion and possible action to forward community and Citizen Advisory Board comments to Washoe County staff on a request for a Regulatory Zone Amendment to change 0.49 acres of property from Low Density Suburban (LDS) to High Density Rural (HDR); and to designate 0.49 acres of property from High Density Rural (HDR) to Low Density Suburban (LDS). This proposal does not increase the number of potential lots.

- Applicant/Property Owner: Rubicon Design Group/Wei Yang
- Location: 0 Erminia Road & 0 Mario Road
- Assessor's Parcel Number: 038-656-08;038-560-29; 038-560-28
- Staff: Chris Bronczyk, Planner; 775-328-3612; Cbronczyk@washoecounty.us
- Reviewing Body: Tentatively scheduled for Planning Commission, July 3, 2018

Chris Bronczyk, Washoe County Planner, introduced himself.

Derek Smith, Rubicon Design Group, provided a project powerpoint presentation and overview: Acreage per lots – zoning regulation, minimum lot size LDS is 1 acre. He said they are swapping the zoning from one parcel to another.

- A Master Plan Amendment to redesignate 0.49± acres of property from Rural Residential (RR) to Suburban Residential (SR); and to redesignate 0.49± acres of property from Suburban Residential (SR) to Rural Residential (RR).
- A Regulatory Zone Amendment to rezone 0.49± acres of property from High Density Rural (HDR) to Low Density Suburban (LDS); and to redesignate 0.49± acres of property from Low Density Suburban (LDS) to High Density Rural (HDR).

Kitty Smith said she is skeptic. She wants to know why they are requesting this. She asked about lot line change. Derek said they want normal lot layout. It will look normal, less paving, fewer driveways.

Carly said she heard this is a re-route utility for better layout.

Gene Gardella asked when and where the meeting was noticed. Kelly Mullen said the courtesy notices were sent to homeowners within 750 foot radius from the proposed project after the application was submitted in June.

Patrick Schickler asked to see a map of existing layout and proposed layouts. Derek said he could email it to him. It hasn't been finalized. It will be part of the tentative map.

Kitty Smith said there is currently one road in. Derek said this proposed change will also help with access.

Daniel said the proposed lot layout is at the end of the application. Derek said he doesn't have two maps to compare. George requested the two maps be presented at the Planning Commission meeting. Derek said he could do that.

Carly asked the best avenue for submitting comments. Chris gave everyone his business card to submit comment.

Daniel asked if it's an exact swap of zoning. No change to density for sake of rational layout. Not creating flags out of zoning. Carly said it's a master plan amendment, if approved by planning commission, you will come back with tentative map. Derek said it depends how the owner wants to go about it. They can only subdivide it once. There is a parcel map committee that meets to review those request. Kelly said 4 lots or less, there is no notice is required. If it's above that, neighbors are noticed.

MOTION: Daniel Lazzareschi recommended support for the proposed adjustments. Dale Lazzarone seconded. Carly said she will follow this project closely. Motion passed unanimously.



June 21, 2018

Chris Bronczyk Planner Washoe County Community Services Department 1001 E. Ninth St., Bldg. A Reno, NV 89512

Re: WMPA18-0005/WRZA18-0005 Mario Road

Dear Mr. Bronczyk,

Thank you for your review of the Mario Road project. Below are responses to the Area Plan policies you referenced. I am available to discuss as needed.

Policy V.27.3 Applicants required to present their items to the Citizen Advisory Board (CAB) must submit a statement to staff regarding how the final proposal responds to the community input received at the CAB.

Response: Community input at the CAB included the following topics, each of which is addressed below: density increase; utility/road layout; lot layout; meeting notice; and further discretionary review.

Density increase - a neighbor asked if this zone change will result in more units. No, it will not. The zone change is a swap of equally-sized zoning areas. No new zoning areas are introduced and there is no net change to the total area of each individual zone. Allowed density now is eleven units and with the change the allowed density is still eleven units. The purpose of the change is to allow for a more rational lot layout.

Utility/road layout and lot layout – a board member asked if this change will allow for reduced road lengths, reduced utility lengths, and an avoidance of flag lots. Yes, these are exactly the reasons for this MPA/ZMA. With this change, driveways, lot layouts, and utility routes can be rationalized. The resulting development of the site can then include a central drive access with regular-shaped lots.

Meeting Notice - a neighbor asked about the noticing process and the noticing boundary. County staff provided detail on the standard noticing process.

Further Discretionary Review – a neighbor asked if the eventual development will be subject to further discretionary review. Yes, it will. If the owner applies for a parcel map, the project will be reviewed by the Washoe County Parcel Map committee. If the owner applies for a tentative map, the project will be reviewed by the Washoe County Planning Commission.

Policy V.27.10 The impact of development on adjacent land uses will be mitigated. The appropriate form of mitigation should be determined through a process of community consultation and cooperation. Applicants should be prepared to demonstrate how the project conforms to this policy.

The project was subject to community consultation, during the recent neighborhood meeting. Additionally, the project site is subject to additional review as noted in the previous answer.

This proposed amendment is a form of mitigation. The change will allow for new houses to be sited primarily along a central access road with a more predictable utility layout. New paving area and graded areas are therefore reduced with this change.

Also as noted, there is no additional density proposed with this change. Development impacts (in terms of density) are therefore neutral with this project.

Based on my meeting notes, I believe my summary is complete. However, if you feel we need to review any of these items, I'm available any time. Thanks again. I can be reached at: (775) 425-4800 or <a href="mailto:dwilson@rubicondesigngroup.com">dwilson@rubicondesigngroup.com</a>. Thank you.

Sincerely,

Derek Wilson Partner

Deep Who



#### **WASHOE COUNTY**

## **COMMUNITY SERVICES DEPARTMENT Engineering and Capital Projects**

1001 EAST 9<sup>TH</sup> STREET PO BOX 11130 RENO, NEVADA 89520-0027 PHONE (775) 328-3600 FAX (775) 328.3699

#### INTEROFFICE MEMORANDUM

DATE: July 9, 2018

TO: Chris Bronczyk, Planning and Building Division

FROM: Kristine R. Klein, P.E., Engineering and Capitol Projects Division

cc: Leo R. Vesely, P.E., Engineering and Capitol Projects Division

Clara Lawson, P.E., Engineering and Capital Projects Division

Dwayne Smith, County Engineer, Engineering and Capital Project Division

SUBJECT: WMPA18-0005 and WRZA18-0005

APN 038-656-08, 038-560-28 & 29

**MARIO ROAD MPA & RZA** 

The Engineering and Capital Projects Division has reviewed the referenced master plan and regulatory zone amendments with respect to traffic requirements in the Verdi Area Plan Policies V.28.3.c - e, and we submit the following comments.

The proposed amendments do not result in an increase in development potential or density, thus there will be no additional traffic impacts beyond the existing zoning. The amendments do not impact the adopted level of service in the Verdi planning area. Therefore, the Engineering and Capital Projects Division waives the requirement for a traffic analysis per Verdi Area Plan Policy V.28.3.c. In addition, since there is no increase in development potential or density, the proposed change will not affect the level of service for the existing transportation facilities (Verdi Area Plan Policy V.28.3.d) or impact existing roadways (Verdi Area Plan Policy V.28.3.e) beyond what the existing zoning allows.

KRK/kk







## **WASHOE COUNTY**

## COMMUNITY SERVICES INTEGRITY COMMUNICATION SERVICE

Reno, Nevada 89520-0027 Phone: (775) 328-3600 Fax: (775) 328-3699

P.O. Box 11130

July 12, 2018

TO: Chris Bronczyk, Planner, CSD, Planning & Building Division

FROM: Vahid Behmaram, Water Management Planner Coordinator, CSD

SUBJECT: WMPA18-0005 and WRZA18-0005, APN 038-656-08, 038-560-28 & 29,

MARIO ROAD MPA & RZA

#### **Project description:**

Amendment involving a change of land use.

The Community Services Department (CSD) recommends approval of this project with the following comments and Water Rights conditions:

#### Comments:

1) The Community Services Department, functioning as the Washoe County Department of Water Resources, has reviewed the referenced master plan and regulatory zone amendments with respect to infrastructure and resource capacity requirements in the Verdi Area Plan Policies V.28.3, and we submit the following condition.

#### **Conditions:**

The proposed amendments do not increase or intensify water resource demand to said parcel. The amendments do not impact the infrastructure and resource capacity requirements in the Verdi planning area. Therefore, the Community Services Department, functioning as the Washoe County Department of Water Resources, waives the requirement for infrastructure and resource capacity in the Verdi Area Plan Policies V.28.3.

4



July 10, 2018

Chris Bronczyk Planner Washoe County Community Services Department 1001 E. Ninth St., Bldg. A Reno, NV 89512

Re: WMPA18-0005/WRZA18-0005 Mario Road – project rationale

Dear Mr. Bronczyk,

I understand you need an explanation of the proposed Mario Road Master Plan amendment and zone change project. As we discussed previously, the proposed change allows for a standard suburban lot layout, without increasing the overall density of the site. Without the change, the lot layout is more complicated and irregular, resulting in convoluted utility layouts and increased road and driveway lengths.

To help explain this rationale, I have included a lot layout for the area showing 11 housing lots. Important features of this layout are: a central roadway serving 9 of the lots; driving access from both the east and west; consistent setbacks/building placement; consistent siting of primary and backup septic fields.

More specifically, the primary layout benefit of the change is that it allows for regular-shaped smaller lots to be placed at the northwest corner of the site. In turn, this allows for regular-shaped larger lots to be placed at the southwest corner, resulting in the more standard layout referenced above.

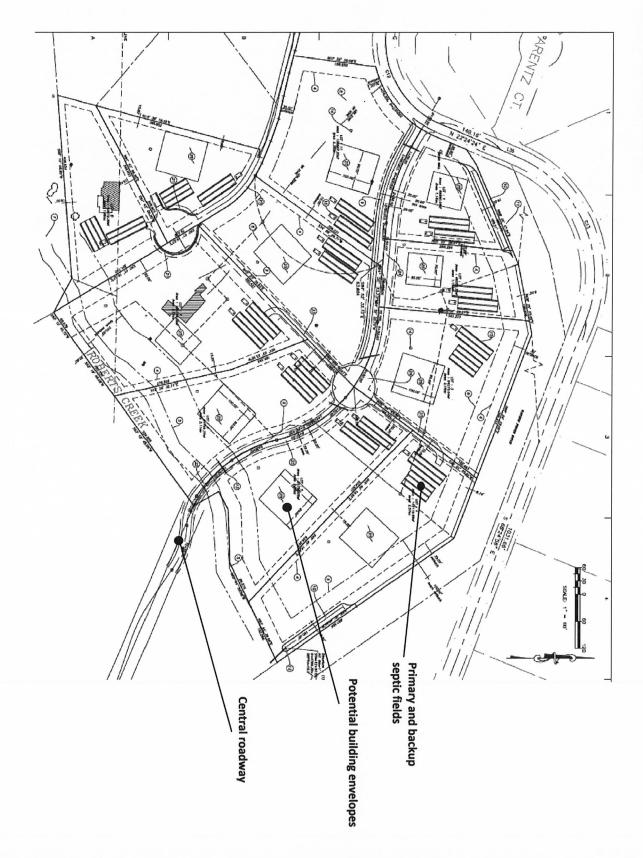
Please see the attached site plan, showing the lot layout that is being developed for the site. If further discussion is needed, I'm available any time. Thanks again for your efforts. I can be reached at: (775) 425-4800 or <a href="mailto:dwilson@rubicondesigngroup.com">dwilson@rubicondesigngroup.com</a>. Thank you.

Sincerely,

Derek Wilson

Derek Who

Partner



## **Mario Road**

## Master Plan Amendment and Regulatory Zone Amendment



Prepared by:



# Mario Road Master Plan Amendment and

## **Regulatory Zone Amendment**

#### Prepared for:

Wei Yang

14920 Chateau Avenue

Reno, NV 89511

#### Prepared by:

Rubicon Design Group, LLC

1610 Montclair Avenue, Suite B

Reno, Nevada 89509

(775) 425-4800

May 15, 2018

#### **Mario Road Master Plan Amendment and Zone Change**

#### **Table of Contents**

Introduction	1
Project Location	1
Existing Conditions	
Request Summary	4
Master Plan Amendment	
Verdi Area Plan	7
Regulatory Zone Amendment	
Development Issues	
Request Findings	
List of Figures:	
=10t 01 1 18ul 031	
Figure 1 – Vicinity Map	1
Figure 2 – Existing Conditions	
Figure 3 – Proposed Mapping Change	
Figure 4 – Existing/Proposed Master Plan Designations	
Figure 5 – Existing/Proposed Zoning	
Tigure 3 Existing/ Froposed Zonnig	10

#### **Appendices:**

Washoe County Development Application MPA Application RZA Application Owner Affidavit Preliminary Title Report Proof of Property Tax Payment

#### **Mario Road Master Plan Amendment and Zone Change**

#### Introduction

This application includes the following requests:

- A Master Plan Amendment to redesignate 0.49± acres of property from Rural Residential (RR) to Suburban Residential (SR); and to redesignate 0.49± acres of property from Suburban Residential (SR) to Rural Residential (RR)
- A **Regulatory Zone Amendment** to rezone 0.49± acres of property from High Density Rural (HDR) to Low Density Suburban (LDS); and to redesignate 0.49± acres of property from Low Density Suburban (LDS) to High Density Rural (HDR).

This request therefore amounts to a swap of land use designations on similarly-sized land areas. No additional density is associated with this request.

#### **Project Location**

The Mario Road site (portions of APNs 038-560-28; 038-560-29; 038-656-08) consists of 0.99± acres located on the south side of Mario Road, east of Arentz Court. Figure 1 (below) depicts the project location.

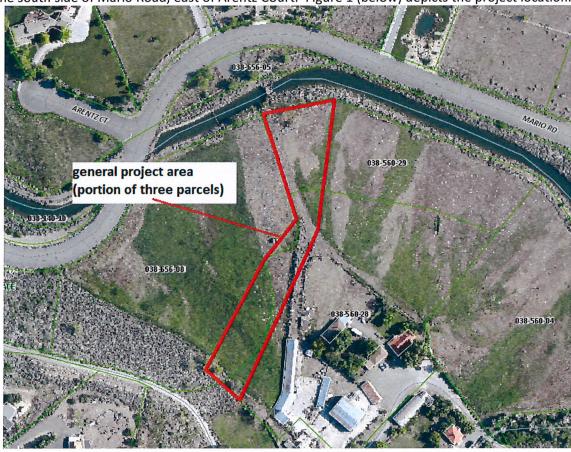


Figure 1 - Vicinity Map

#### **Existing Conditions**

The project area itself is vacant. Of the three affected parcels, one is occupied with a dwelling and associated buildings. The other two parcels are fully vacant. Surrounding land uses are residential, although the project area is also bordered by a TMWA ditch. Interstate 80 and the railroad track pass to the north of the site. The site is accessed via Mario Road, which connects to the neighborhood to the west.

In general, the site slopes down from south to north. The project area includes only moderate grades but the overall area exhibits considerable topography. The surrounding area is developed to a suburban density and includes a suburban-style road network. Figure 2 (below) contains photographs showing the property.



View of site from Mario Road, looking east

Figure 2 – Existing Conditions



View of site from Mario Road, looking south

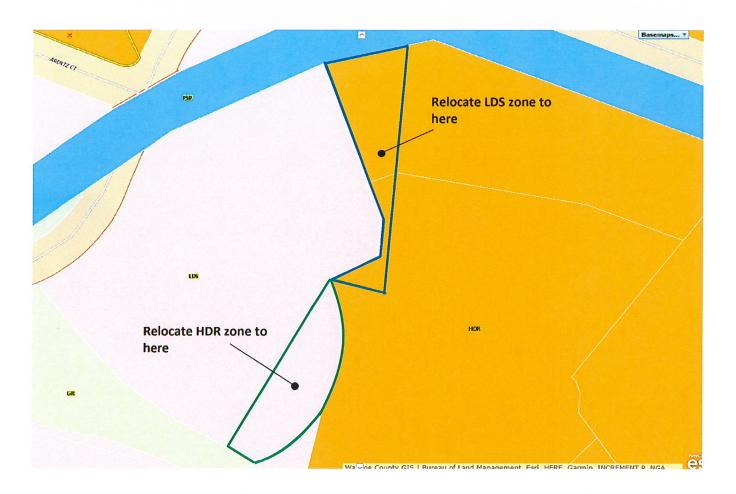


Looking southeast across site from Mario Road/Arentz Court intersection

Figure 2 – Existing Conditions (continued)

#### **Request Summary**

This application includes two land use requests: a Master Plan Amendment (MPA) and a Regulatory Zone Amendment (RZA). The request amounts to a swap of land use designations, on two adjacent land areas. There is no net increase in development potential or density with this change. Figure 3 provides a simple graphic showing the net result of the proposed change zoning change. Figures 4 and 5 provide specific detail on existing and proposed designations. Please note the boundaries shown in Figure 3 are approximate. For precise boundaries, refer to the engineering drawing provided with this application.



**Figure 3 Proposed Mapping Change** 

The purpose of this request is to rationalize the zoning boundaries. The existing boundaries of both the parcels and the zones are highly irregular, making it difficult to design housing lots that adhere to the zoning boundaries. This zone swap will allow for a reasonable and regular lot layout, without changing the development density of the area.

An additional consideration is that the area is not served by a sewer system. All houses in the area will be connected to a septic tank. These tanks require leach fields and associated setbacks. This zone swap will allow for more effective placement of septic systems.

#### **Master Plan Amendment**

It is proposed to redesignate 0.49± acres of property from Rural Residential (RR) to Suburban Residential (SR); and to redesignate 0.49± acres of property from Suburban Residential (SR) to Rural Residential (RR). In effect, equal sized parcels of land are trading Master Plan designations. The Master Plan designations for the area therefore retain their overall sizes and intensities.

Figure 4, on the following page, shows existing and proposed Master Plan designations. Note that the proposed change does not introduce new designations to the area. It simply rearranges the existing designations in a manner that allows for more rational zoning boundaries and therefore more rational development.

Note also the existing designations do not follow predictable boundaries due to topography and convoluted parcel lines. Amending the boundaries will therefore not disrupt any existing plan or layout.



**Existing Master Plan designations** 



Proposed Master Plan designations
Figure 4 – Existing/Proposed Master Plan Designations

The proposed change will allow the site to be developed in a rational manner that does not result in oddly configured lots, driveways, and utility layouts.

This proposed change does not introduce new uses to the area, nor does it increase the density of development. The site qualifies for the same number of housing units in both the existing and proposed condition.

This request is very modest in size and does not result in a substantial change to the Master Plan. Nonetheless, there are policies in the Washoe County Master Plan that are relevant to the request. These policies are listed and addressed below:

LUT.2.1 Ensure that existing and proposed land uses are compatible.

This request does not introduce any new land uses or land use designations to the area. The proposed land use designations are already present in the area. They have already been deemed compatible.

LUT.3.3 Single family detached residential development shall be limited to a maximum of five (5) dwelling units per acre.

This request conforms to this policy. Density is not increased with this request.

LUT.3.4 Strengthen existing neighborhoods and promote infill development.

This request promotes infill development by making the area more suitable for standard residential lots.

LUT.18.1 Design neighborhood circulation to balance the safe and efficient movement of local pedestrian and bicycle traffic with the need to accommodate vehicular traffic.

This request allows for a more rational layout to residential lots in the area. This will allow for logical driveway and road layouts and permit safe traffic patterns.

#### Verdi Area Plan

The site is contained within the Verdi Area Plan. This Plan establishes constraints and goals for area development. This request conforms with the Area Plan in the following manner:

Goal One: The pattern of land use designations in the Verdi Area Plan Rural Character Management Area will implement and preserve the community character described in the Character Statement.

This request maintains the existing land use pattern for the area.

Goal Eleven: The pattern of land use designations in the Verdi Area Plan will implement and preserve the community character described in the Character Statement.

This request does not alter the community character. This change is too small to produce any significant changes to the area and it does not increase the development potential for the area.

Policy V.28.2 For amendments that propose to revise either the Vision and Character Statement or Goal One and its associated policies, a series (e.g. at least three meetings) of community visioning workshops with the Verdi Citizen Advisory Board (CAB) shall be conducted. The public input resulting from these workshops shall be included and discussed in the staff analysis of the proposed amendment.

This request does not change either the Vision and Character Statement or Goal 1 of the Area Plan.

Policy V.28.3 In order for the Washoe County Planning Commission to recommend approval of any amendment involving a change of land use, the following findings must be made:

This request revises the layout of land uses, it does not introduce new density to the area or seek to establish zoning categories that are not already in place in the area. In other words, there is no 'change of land use'. As such, it could be argued that this policy is not directly relevant. However, in the interest of thoroughness, it is addressed here.

a. Sufficient infrastructure and resource capacity exists to accommodate the proposed change and all other planned and existing land use within the Verdi planning area, as determined by the Washoe County Department of Water Resources and Community Development staff;

The site has had residential zoning for many years. This request seeks to use the existing zoning and density allowance but move zoning boundaries to allow for a more rational site layout. Utility needs for any future development are the same as currently utilized by neighboring lots.

Discussions with County staff indicate the property is suitable for the installation of domestic water and septic systems. It will be the responsibility of the property owner to prove that any future development plans function properly and meet health department regulations. This includes percolation tests, leach field designs, setbacks from wells, etc.

b. The proposed change has been evaluated by the Washoe County Department of Water Resources and found consistent with all existing (or concurrently updated) water and wastewater resources and facilities plan provisions. The Department of Water Resources may waive this finding for proposals that are determined to have minimal impacts;

Preliminary discussions with County staff, including Water Resources and Health Department personnel, indicate this area is suitable for residential development, consistent with existing development in the area.

This request will be reviewed by all relevant County staff. Any future development will adhere to the requirements.

c. A traffic analysis has been conducted that clearly identifies the impact to the adopted level of service within the Verdi planning area and the improvements likely to be required to maintain/achieve the adopted level of service. This finding may be waived by the Department of Public Works for projects that are determined to have minimal impacts. The Department of Public Works may request any information it deems necessary to make this determination;

This request does not increase the site density allowance. Therefore, no additional impacts are generated with this request.

d. If the proposed change will result in a drop below the established policy level of service (as established by Washoe County) for existing transportation facilities, the necessary improvements required to maintain the established level of service will be constructed concurrently with any project; OR, the necessary improvements are scheduled for construction in either the Washoe County Capital Improvements Program or the short range (i.e. 5year) Regional Transportation Improvement Program (TIP);

This request does not result in any new impacts, beyond what is already allowed by the existing zoning.

e. If roadways impacted by the proposed change are currently operating below adopted levels of service, the proposed change will not require infrastructure improvements beyond those already scheduled in either the Washoe County Capital Improvements Program or the short range (i.e. 5-year) Regional Transportation Improvement Program (TIP); and,

Roads are generously sized for the limited traffic in the area. This request does not generate new impacts.

f. For amendments that propose new or intensified commercial land use, the scale of the intended use has been shown to be community serving and local in nature.

This request does not introduce any commercial uses to the area.

#### **Regulatory Zone Amendment**

The second component of this request is a Regulatory Zone Amendment (RZA). Similar to the MPA, this zoning amendment is a swap of areas. This RZA follows exactly the same boundaries as the MPA described above.

In summary, the RZA seeks to move  $0.49 \pm acres$  of property from High Density Rural (HDR) to Low Density Suburban (LDS); and to redesignate  $0.49 \pm acres$  of property from Low Density Suburban (LDS) to High Density Rural (HDR).

Figure 5 (following page) depicts the existing zoning and the proposed zoning for the project site.



**Existing Zoning Designation** 



**Proposed Zoning Designation** 

Figure 5 – Existing and Proposed Zoning

#### **Development Issues**

These MPA and RZA requests do not grant an entitlement to any development. Actual development of the site is subject to review by Washoe County for zoning compliance and health department compliance. Site design and housing lot layouts will be designed to the satisfaction of the Planning, Engineering, and Building Departments.

Note that the property owner is concurrently pursuing parcel maps and single-family housing layouts for the property. Applications relating to this are being submitted to Washoe County for review and include 11 parcels. This same unit count of 11 parcels is allowed under the current zoning layout. However, the change requested here allows for a simplified, rational layout.

#### Road Access

The site is served by existing roads and is adjacent to Mario Road. Mario Road is built to current subdivision standards. Overall traffic generation from the site is well below the threshold for further study, based on Washoe County standards. Eleven houses are estimated to produce 11 peak hour trips, far below the County standard for a traffic study of 80 peak hour trips.

The project site has multiple access points, including from Erminia Road and east and west access points from Mario Road. These multiple access points are more than sufficient to serve the project area.

#### Utilities/Infrastructure

There are existing well and septic systems on site and throughout the area. These systems will be upgraded where possible, to serve new development. Any systems that do not meet current health and engineering standards will be abandoned. There is no need to extend additional public services to the site.

#### Emergency Services

The site is already served by REMSA, the Washoe County Sheriff's Office and by area fire stations. The modest size of the property precludes any measurable impacts.

#### **Request Findings**

The Washoe County Development Code establishes legal findings that must be made by the Planning Commission and Board of County Commissioners in order to approve Master Plan Amendment and Regulatory Zone Amendment requests. These findings are listed below and are addressed in **bold face** type.

#### Master Plan Amendment

When adopting an amendment, the Commission shall make all required findings contained in the area plan

for the planning area in which the property that is the subject of the Master Plan amendment is located and, at a minimum, make at least three of the following findings of fact unless a military installation is required to be noticed, then in addition to the above, a finding of fact pursuant to subsection (6) shall also be made:

(1) Consistency with Master Plan. The proposed amendment is in substantial compliance with the policies and action programs of the Master Plan.

The requested change does not alter the Master Plan designations for the area. All designations included in this request are already present. The proposed amendment is consistent with surrounding uses and designations.

(2) Compatible Land Uses. The proposed amendment will provide for land uses compatible with (existing or planned) adjacent land uses, and will not adversely impact the public health, safety or welfare.

The amendment preserves all existing uses, at the present density. Current allowed uses are residential and this will not change with this amendment. There are no compatibility issues raised with this amendment.

(3) Response to Change Conditions. The proposed amendment responds to changed conditions or further studies that have occurred since the plan was adopted by the Board of County Commissioners, and the requested amendment represents a more desirable utilization of land.

This amendment is a more desirable utilization of land in that it allows for a more rational, sensible lot layout. Rather than oddly shaped lots this amendment will allow for a more standardized layout. This in turn allows for a more predictable utility layout, safe driveway configurations, and better spacing between residences.

The condition that has changed is that the area has transitioned to suburban-style development over the years. However, this transition occurred through small-scale, uncoordinated development. The result is parcel and zoning boundaries that do not follow a predictable pattern, as a more planned subdivision would. This request is an attempt to rationalize the zoning boundaries for this small project area.

(4) Availability of Facilities. There are or are planned to be adequate transportation, recreation, utility, and other facilities to accommodate the uses and densities permitted by the proposed Master Plan designation.

This change creates no new demand for services beyond what is already allowed by the zoning. There is no density increase associated with this request.

The area is well served by existing roads. Discussions with County staff indicate the site can develop on well and septic systems, provided Health Department regulations are adhered to.

(5) Desired Pattern of Growth. The proposed amendment will promote the desired pattern for the orderly physical growth of the County and guides development of the County based on the projected

population growth with the least amount of natural resource impairment and the efficient expenditure of funds for public services.

The amendment does not alter the growth pattern of the County. The proposed amendment area is very modest in size and this request does not introduce new land use designations.

(6) Effect on a Military Installation. The proposed amendment will not affect the location, purpose and mission of the military installation.

#### Not applicable.

- Regulatory Zone Amendment
- (1) Consistency with Master Plan. The proposed amendment is in substantial compliance with the policies and action programs of the Master Plan.

Similar to the Master Plan discussion, this Zoning Amendment does not introduce new designations to the area. The requested zones are already in place in the area. The amendment is simply swapping two similarly-sized areas.

Because the requested zones are already in place in the area, they have already been found to be compatible with the area. With this zone change, the project site will still match surrounding property in terms of zoning and development potential.

No incompatible zoning interactions are created.

(2) Compatible Land Uses. The proposed amendment will provide for land uses compatible with (existing or planned) adjacent land uses, and will not adversely impact the public health, safety or welfare.

Surrounding land uses are residential. This zone change preserves the residential designation (and density) of the project area. No new uses or densities are introduced.

(3) Response to Change Conditions.; more desirable use. The proposed amendment responds to changed conditions or further studies that have occurred since the plan was adopted by the Board of County Commissioners, and the requested amendment represents a more desirable utilization of land.

This amendment is a more desirable utilization of land in that it allows for a more rational, sensible lot layout. Rather than oddly shaped lots this amendment will allow for a more standardized layout. This in turn allows for a more predictable utility layout, safe driveway configurations, and better spacing between residences.

The condition that has changed is that the area has transitioned to suburban-style development over the years. However, this transition occurred through small-scale, uncoordinated development. The result is

parcel and zoning boundaries that do not follow a predictable pattern, as a more planned subdivision would. This request is an attempt to rationalize the zoning boundaries for this small project area.

(4) Availability of Facilities. There are or are planned to be adequate transportation, recreation, utility, and other facilities to accommodate the uses and densities permitted by the proposed amendment.

This change creates no new demand for services beyond what is already allowed by the zoning. There is no density increase associated with this request.

The area is well served by existing roads. Discussions with County staff indicate the site can develop on well and septic systems, provided Health Department regulations are adhered to.

(5) No Adverse Affects. The proposed amendment will not adversely affect the implementation of the policies and action programs of the Washoe County Master Plan.

As detailed in the *Development Issues* section this report, this amendment, and subsequent development, do not adversely affect the County Master Plan or other property in the area. Partly this is due to the modest size of the project. Also, this amendment does not increase the allowed density of the site. Development of the site at the allowed density is already accounted for in the Master Plan.

(6) Desired Pattern of Growth. The proposed amendment will promote the desired pattern for the orderly physical growth of the County and guides development of the County based on the projected population growth with the least amount of natural resource impairment and the efficient expenditure of funds for public services.

The amendment promotes orderly growth by creating more rational zoning boundaries, and therefore a more rational lot layout.

The project does not require additional public expenditure on infrastructure.

(7) Effect on a Military Installation When a Military Installation is Required to be Noticed. The proposed amendment will not affect the location, purpose and mission of the military installation.

Not applicable.

**APPENDIX** 

# **Washoe County Development Application**

Your entire application is a public record. If you have a concern about releasing personal information, please contact Planning and Building staff at 775.328.6100.

Project Information		Staff Assigned Case No.:			
		and Zone Chang			
Droiget					
Description Aujust the bour		sting RR and SR designation allow a more rational hous			
Project Address: Mario Road, B	elli Ranch area				
Project Area (acres or square fe	et): 0.99 acres				
Project Location (with point of reference to major cross streets AND area locator):					
East of intersect	tion of Mar	rio Road and Are	ntz Court.		
Assessor's Parcel No.(s):	Parcel Acreage:	Assessor's Parcel No.(s):	Parcel Acreage:		
portion of 038-656-08	4.70	portion of 038-560-28	4.52		
portion of 038-560-29	2.16				
Section(s)/Township/Range: S	ection 15 T19N R18E				
Indicate any previous Washo Case No.(s).	e County approval	s associated with this applicat	ion:		
Applicant Inf	ormation (attach	additional sheets if necess	ary)		
Property Owner:		Professional Consultant:			
Name: Wei Yang		Name: Rubicon Design Group			
Address: 14920 Chateau Ave.		Address: 1610 Montclair Avenue	9		
Reno, NV	Zip: 89511	Reno, NV	Zip: 89523		
Phone: 775-324-9925	Fax:	Phone: 775-527-6710	Fax:		
Email: weiyang9264@yahoo.cor	n	Email: dwilson@rubicondesigng	roup.com		
Cell:	Other:	Cell: 775-527-6710	Other:		
Contact Person: Wei Yang	3-1	Contact Person: Derek Wilson			
Applicant/Developer:		Other Persons to be Contact	ed:		
Name: Wei Yang		Name: Hunter Creek Engineering			
Address: 14920 Chateau Ave.		Address: 2216 Dickerson Road			
Reno, NV	Zip: 89511	Reno, NV	Zip: 89503		
Phone: 775-324-9925	Fax:	Phone: 775-324-9925	Fax:		
Email: weiyang9264@yahoo.cor	n	Email: huntcreek@sbcglobal.net			
Cell:	Other:	Cell: 775-772-4737	Other:		
Contact Person: Wei Yang		Contact Person: Michael Burgoy	/ne		
	For Office	Use Only			
Date Received:	Initial:	Planning Area:			
County Commission District:		Master Plan Designation(s):			
CAB(s):		Regulatory Zoning(s):			

## Master Plan Amendment Supplemental Information

(All required information may be separately attached)

Chapter 110 of the Washoe County Code is commonly known as the Development Code. Specific references to Master Plan amendments may be found in Article 820, Amendment of Master Plan.

The Washoe County Master Plan describes how the physical character of the County exists today and is planned for the future. The plan is adopted by the community and contains information, policies and a series of land use maps. The Master Plan provides the essential framework for creating a healthy community system and helps guide decisions about growth and development in the County. The following are general types of requests the County receives to amend the Master Plan. Please identify which type of amendment you are requesting:

M	A request to change a master plan designation(s) from the adopted master plan and/or area plan maps
0	A request to add, amend, modify or delete any of the adopted policies found in the elements of the Master Plan
	A request to add, amend, modify or delete any of the adopted policies in the area plans
	A request to add, amend, modify or delete specific language found in the area plans
•	Other (please identify):

Please complete this questionnaire to ensure consistent review of your request to amend the Washoe County Master Plan. Staff will review the application to determine if the amendment request is in conformance with the policies and language within the elements and area plans of the Master Plan or if the information provided supports a change to the plan. Please provide a brief explanation to all questions.

1. What is the Master Plan amendment being requested at this time?

To redesignate 0.49± acres of property from Rural Residential (RR) to Suburban Residential (SR); and to redesignate 0.49± acres of property from Suburban Residential (SR) to Rural Residential (RR).

This amendment does not increase the development potential of the site.

2. What conditions have changed and/or new studies have occurred since the adoption of the Washoe County Master Plan that supports the need for the amendment request?

The amendment allows for a more rational lot layout, including more logical siting of utilities, driveways, and buildings. The amendment therefore 'represents a more desirable utilization of land' per Finding 3 of the Master Plan Amendment Required Findings.

The condition that has changed is that the area has transitioned to suburban-style development over the years. However, this transition occurred through small-scale, uncoordinated development. The result is parcel and zoning boundaries that do not follow a predictable pattern as a more planned subdivision would. This request is an attempt to rationalize the zoning boundaries for this small project area.

- 3. Please provide the following specific information.
  - a. What is the location (address or distance and direction from nearest intersection)? Please attach a legal description.

The Mario Road site (portions of APNs 038-560-28; 038-560-29; 038-656-08) consists of 0.99± acres located on the south side of Mario Road, directly east of the intersection with Arentz Court.

A legal description of the site is included with the application materials.

b. Please list the following (attach additional sheet if necessary):

APN of	Master Plan	Existing	Proposed	Proposed Acres
Parcel	Designation	Acres	Master Plan	·
			Designation	
portion of 038-656-08	mix SR and R	4.70	mix SR, RR, and R	4.70
portion of 038-560-29	RR	2.16	mix RR and SR	2.16
portion of 038-560-28	mix RR and SR	4.52	mix RR and SR	4.52

c. What are the adopted land use designations of adjacent parcels?

North	SR	
South	RR	
East	RR	
West	SR and R	

4. Describe the existing conditions and uses located at the site or in the vicinity (i.e. vacant land, roadways, buildings, etc.):

The project area itself is vacant but parcel -28 contains a single family residence and associated out-buildings.

The site is served by existing roads. Please see the attached application report for more detailed information including site photos and engineering exhibits.

5. Describe the natural resources associated with the site under consideration. Your description should include resource characteristics such as water bodies, vegetation, topography, minerals, soils and wildlife habitat.

The project area is surrounded by residential parcels. There is an aquaduct adjacent to the site, owned by TMWA. The requested amendment does not impact the aquaduct in any way and future development will not disturb the aquaduct.

Topography of the project area is gently sloping to the north.

of the	Is property located in the 100-year floodplain? (If yes, please attach documentation of the externor of the floodplain and any proposed floodplain map revisions in compliance with Washoe Coun Development Code, Article 416, Flood Hazards, and consultation with the Washoe Coun Engineering.)					
	Yes	■ No				
Exp	lanation:					
desc		es, please attach a preliminary delineation map an e on the wetlands. Impacts to the wetlands may requir of Engineers.)				
	Yes	■ No				
yes,		n excess of 15 percent and/or significant ridgelines? rements contained in Article 424, Hillside Developme				
	Yes	■ No				
Expl	anation:					

6. Describe whether any of the following natural resources or systems are related to the proposed

	zards such as active faults; hillside or mountainous areas; is or flash floods; is near a stream or riparian area such as the oundwater recharge?
☐ Yes	■ No
Explanation:	
The project site is roughly 66	0 feet south of the Truckee River.
Does property contain prime farmlar and/or wildlife mitigation route?	nd; is within a wildfire hazard area, geothermal or mining area
□ Yes	■ No
Explanation:	
The site is served by Truckee characteristics as surrounding	e Meadows FPD and exhibits the same fire g residential development.
ase describe whether any archaeolo ssociated with the proposed amendr	ogical, historic, cultural, or scenic resources are in the vicinity ment:
Yes	■ No
lanation:	
	subject to avalanches, landslides, Truckee River, and/or an area of grups are a property contain prime farmla and/or wildlife mitigation route?  Does property contain prime farmla and/or wildlife mitigation route?  Yes  Explanation:  The site is served by Truckee characteristics as surroundin

7.

■ Yes			No	
f yes, please identify t	he following quantities a	ınd doc	umentation numbers rela	tive to the water ri
a. Permit #	45176, 21764		acre-feet per year	
b. Certificate #	12056, 5972		acre-feet per year	
c. Surface Claim #	V02995, V02996		acre-feet per year	
d. Other #			acre-feet per year	
			showing the above in	
			showing the above in erved through domes	
residential develor	oment at the site will	l be se	erved through domes cation of land use, please	tic wells.
residential develop	oment at the site will	ntensifi	erved through domes cation of land use, please	tic wells.
residential develop	nendment involves an ir	ntensifi	erved through domes cation of land use, please	tic wells.
residential develop	nendment involves an ir	ntensifi	erved through domes cation of land use, please	tic wells.
residential develop	nendment involves an ir	ntensifi	erved through domes cation of land use, please	tic wells.
residential develop	nendment involves an ir	ntensifi	erved through domes cation of land use, please	tic wells.
residential develop	nendment involves an ir	ntensifi	erved through domes cation of land use, please	tic wells.
f. If the proposed an water rights will be	nendment involves an ir	ntensifi	erved through domes cation of land use, please	tic wells.
f. If the proposed an water rights will be	nendment involves an ir	ntensifi	erved through domes cation of land use, please	tic wells.
f. If the proposed an water rights will be	nendment involves an ir	ntensifi	erved through domes cation of land use, please	tic wells.

	e describe the sourd ystem Type:	ce and timing of	the water fa	acilities necessary	to serve the am	endment:
	Individual wells					
		Drovidor				
	Private water	Provider:				
	☐ Public water	Provider:				
b. Av	vailable:					
į	■ Now	☐ 1-3 yea	rs	☐ 3-5 years	□ 5+ y	/ears
c. W	ashoe County Capi	tal Improvement	s Program	project?		
. [	☐ Yes			No		
Im	a public facility is aprovements Progra ailability of water se	ım and not avail				
Vhat amend	is the nature and Iment?	I timing of sev	ver service	es necessary to	accommodate	the proposed
a. Sy	stem Type:					
	Individual septic					
	Public system	Provider:				
. Ava	ailable:					
	Now	☐ 1-3 year	s	☐ 3-5 years	□ 5+ ye	ears
. Wa	ashoe County Capita	al Improvements	Program <sub>I</sub>	oroject?		
	l Yes			No		
			•			

9.

10.

(	Improvements Program availability of sewer ser	proposed and is currently not listed in the Washoe County Capital and not available, please describe the funding mechanism for ensuring vice. If a private system is proposed, please describe the system and the s) for the proposed facility.
	Please identify the street na he regional freeway system	ames and highways near the proposed amendment that will carry traffic to
	Boomtown Garson Ro	
12. V	Vill the proposed amendm eport will be required. See	ent impact existing or planned transportation systems? (If yes, a traffic attached Traffic Impact Report Guidelines.)
	☐ Yes	■ No
13. C	Community Services (provid	ed and nearest facility):
	a. Fire Station	TMFPD Stations 35 and 351
	b. Health Care Facility	Saint Mary's Northwest Urgent Care
	c. Elementary School	Verdi
	d. Middle School	Billinghurst
	e. High School	McQueen
	f. Parks	Mario Road Open Space, Truckee River Greenbelt
	g. Library	Verdi Library
	h. Citifare Bus Stop	I80/Robb Drive
_	·	

Population Element:
Master Plan policies are discussed more fully in the attached report.
The project allows for residential development within the TMSA, as called for in the Master Plan.
Conservation Element:
The project encourages infill development on residentially-zoned land. The project does not extend the urban-wildland interface.
Housing Element:  The project addresses the regional need for housing by making the site more amenable to a functional single family lot layout.
Land Use and Transportation Element:
The project site is too small to have a meaningful impact on regional land use and transportation issues. However, by encouraging development in an existing residential area, this project addresses compact development. It does not require the extension of road and utility infrastructure.

	e.	Public Services and Facilities Element:
		The area is already served by public agencies. Facilities needs will be minimal as the developer will be responsible for water and sewer provision.
		Advantad avec view (a)
	f.	Adopted area plan(s):
		The project conforms to the Verdi Area Plan because it maintains the existing development pattern. There is no change of intensity with this project.
		The requested land use categories and zones are already present on the property. This request simply rearranges the borders.
15.	If the	ne area plan includes a <u>Plan Maintenance</u> component, address all policies and attach all studies analysis required by the Plan Maintenance criteria.

## **Applicant Comments**

This page can be used by the applicant to support the regulatory zone amendment request and should address, at a minimum, how one or more of the findings for an amendment are satisfied. (Please referrer to Article 820 of the Washoe County Development Code for the list of Findings.)

Please see attached report and engineering exhibits.	

## Regulatory Zone Amendment Supplemental Information

(All required information may be separately attached)

Chapter 110 of the Washoe County Code is commonly known as the Development Code. Specific references to Regulatory Zone amendments may be found in Article 821, Amendment of Regulatory Zone.

Please complete this questionnaire to ensure consistent review of your request to amend the Washoe County Zoning Map. Please provide a brief explanation to all questions answered in the affirmative.

To redesignate 0.49± acres of property from Low Density Suburban (LDS) to High
Density Rural (HDR); and to redesignate 0.49± acres of property from High Density
Rural (HDR) to Low Density Suburban (LDS).

This amendment does not increase the development potential of the site.

1. Please describe the Regulatory Zone amendment request:

- 2. List the Following information regarding the property subject to the Regulatory Zone Amendment.
  - a. What is the location (address, assessor's parcel number or distance and direction from nearest intersection)?

The Mario Road site (portions of APNs 038-560-28; 038-560-29; 038-656-08) consists of 0.99± acres located on the south side of Mario Road, directly east of the intersection with Arentz Court.

A legal description of the site is included with the application materials.

b. Please list the following (attach additional sheet if necessary):

APN of Parcel	Master Plan Designation	Current Zoning	Existing Acres	Proposed Zoning	Proposed Acres
portion of 038-656-08	mix SR and R	mix LDS and GR	4.70	mix LDS, HDR and GR	4.70
portion of 038-560-29	RR	HDR	2.16	mix HDR and LDS	2.16
portion of 038-560-28	mix RR and SR	mix HDR and LDS	4.52	mix HDR and LDS	4.52
					-

c. What are the regulatory zone designations of adjacent parcels?

	Zoning	Use (residential, vacant, commercial, etc,)
North	strip of PSP, then LDS, HDR	TMWA aquaduct, then residential parcels
South	LDS	residential
East	HDR	residential
West	GR, PSP	open space, residential

3. Describe the existing conditions and uses located at the site or in the vicinity (i.e. vacant land, roadways, easements, buildings, etc.):

The project area itself is vacant but parcel -28 contains a single family residence and associated out-buildings.

The site is served by existing roads. Please see the attached application report for more detailed information including site photos and engineering exhibits.

the aquaduct in any way and future development will not disturb the aquaduct.  Topography of the project area is gently sloping to the north.  5. Does the property contain development constraints such as floodplain or floodways, wetlands, sloor hillsides in excess of 15%, geologic hazards such as active faults, significant hydrologic resour or major drainages or prime farmland?  Pes  No  Explanation:  The project area is very modest in size and does not contain any exceptional features.	4.	Describe the natural resources associated with the site under consideration. Your description should include resource characteristics such as water bodies, vegetation, topography, minerals, soils and wildlife habitat.				
5. Does the property contain development constraints such as floodplain or floodways, wetlands, slo or hillsides in excess of 15%, geologic hazards such as active faults, significant hydrologic resour or major drainages or prime farmland?  Pes  No  Explanation:  The project area is very modest in size and does not contain any exceptional features.  Please describe whether any archaeological, historic, cultural, or scenic resources are in the victor associated with the proposed amendment:  No		adjacent to the site, owned by TMWA. The requested amendment does not impact				
or hillsides in excess of 15%, geologic hazards such as active faults, significant hydrologic resource major drainages or prime farmland?  Pes  No  Explanation:  The project area is very modest in size and does not contain any exceptional features.  Please describe whether any archaeological, historic, cultural, or scenic resources are in the vice or associated with the proposed amendment:  No  No		Topography of the project area is gently sloping to the north.				
Explanation:  The project area is very modest in size and does not contain any exceptional features.  6. Please describe whether any archaeological, historic, cultural, or scenic resources are in the vice or associated with the proposed amendment:	5.	Does the property contain development constraints such as floodplain or floodways, wetlands, slopes or hillsides in excess of 15%, geologic hazards such as active faults, significant hydrologic resources or major drainages or prime farmland?				
The project area is very modest in size and does not contain any exceptional features.  6. Please describe whether any archaeological, historic, cultural, or scenic resources are in the vice or associated with the proposed amendment:    Please describe whether any archaeological, historic, cultural, or scenic resources are in the vice or associated with the proposed amendment:		☐ Yes ☐ No				
features.  6. Please describe whether any archaeological, historic, cultural, or scenic resources are in the victor associated with the proposed amendment:   Yes  No		Explanation:				
	6.	Please describe whether any archaeological, historic, cultural, or scenic resources are in the vicinity or associated with the proposed amendment:				
		☐ Yes ☐ No				
		·				

documents, including chain of title to the original			cations. Please provide copies of all water right water right holder.)			
■ Yes			No			
If yes, please identify t	he following quantities a	and doo	cumentation numbers i	relative to the	water righ	
a. Permit #	45176, 21764		acre-feet per year			
b. Certificate #	12056, 5972		acre-feet per year			
c. Surface Claim #	V02995, V02996		acre-feet per year			
d. Other #			acre-feet per year			
	endment involves an in available to serve the ac			ase identify h	now sufficie	
water rights will be		ddition		ase identify h	now sufficie	
water rights will be	available to serve the ad	ddition		ase identify h	now sufficie	
water rights will be	available to serve the ad	ddition		ase identify h	now sufficie	
water rights will be	available to serve the ad	ddition		ase identify t	now sufficie	
water rights will be	available to serve the ad	ddition		ase identify h	now sufficie	
water rights will be	available to serve the ad	ddition		ase identify h	now sufficie	
water rights will be	available to serve the ad	ddition		ase identify h	now sufficie	
water rights will be	available to serve the ad	ddition		ase identify h	now sufficie	
water rights will be	available to serve the ad	ddition		ase identify h	now sufficie	

8. PI a.	ease describe the source System Type:	and timing of the water f	acilities necessary to ser	ve the amendment:
Г	Individual wells			
	☐ Private water	Provider:		
	☐ Public water	Provider:		
b.	Available:			
i	Now	☐ 1-3 years	☐ 3-5 years	☐ 5+ years
c.	Is this part of a Washoe	County Capital Improver	ments Program project?	
d.		proposed and is currer and not available, pleas rice:		
	at is the nature and rendment?  System Type:	timing of sewer service	es necessary to accor	nmodate the proposed
	I Individual septic			
		Provider:		
b.	Available:			
	Now	☐ 1-3 years	☐ 3-5 years	☐ 5+ years
c.	Is this part of a Washoe	County Capital Improvem	ents Program project?	
	Yes		No	

9.

Improvements Program availability of sewer ser	proposed and is currently not listed in the Washoe County Capital and not available, please describe the funding mechanism for ensuring vice. If a private system is proposed, please describe the system and the (s) for the proposed facility.
10. Please identify the street na the regional freeway system	tmes and highways near the proposed amendment that will carry traffic to
Boomtown Garson Roa	ad
	ent impact existing or planned transportation systems? (If yes, a traffic attached Traffic Impact Report Guidelines.)
☐ Yes	■ No
12. Community Services (provid	ed and nearest facility):
a. Fire Station	TMFPD Stations 35 and 351
b. Health Care Facility	Saint Mary's Northwest Urgent Care
c. Elementary School	Verdi
d. Middle School	Billinghurst
e. High School	McQueen
f. Parks	Mario Road Open Space, Truckee River Greenbelt
g. Library	Verdi Library
h. Citifare Bus Stop	l80/Robb Drive

## Projects of Regional Significance Information – for Regulatory Zone Amendments

Nevada Revised Statutes 278.026 defines "Projects of Regional Significance". Regulatory Zone amendment requests for properties within the jurisdiction of the Truckee Meadows Regional Planning Commission (TMRPC) must respond to the following questions. A "Yes" answer to any of the following questions may result in the application being referred first to the Truckee Meadows Regional Planning Agency for submission as a project of regional significance. Applicants should consult with County or Regional Planning staff if uncertain about the meaning or applicability of these questions.

1.	Will the full development potential of the Regul less than 938 employees?	atory Zone amendment increase employment by not
	☐ Yes	■ No
2.	Will the full development potential of the Regumore units?	latory Zone amendment increase housing by 625 or
	☐ Yes	■ No
3.	Will the full development potential of the accommodations by 625 or more rooms?	e Regulatory Zone amendment increase hotel
	☐ Yes	■ No
4.	Will the full development potential of the Regula gallons or more per day?	atory Zone amendment increase sewage by 187,500
	☐ Yes	■ No
5.	Will the full development potential of the Regula acre-feet or more per year?	atory Zone amendment increase water usage by 625
	☐ Yes	■ No
3.	Will the full development potential of the Regul more average daily trips?	atory Zone amendment increase traffic by 6,250 or
	☐ Yes	■ No
7.	Will the full development potential of the Repopulation from kindergarten to 12 <sup>th</sup> grade by 325	egulatory Zone amendment increase the student students or more?
	☐ Yes	■ No

## **Applicant Comments**

This page can be used by the applicant to support the regulatory zone amendment request and should address, at a minimum, how one or more of the findings for an amendment is satisfied. (Please refer to Article 821 of the Washoe County Development Code for the list of Findings.)

Please see attached report and engineering exhibits.					

APN#: N/A (water rights)

Recording Requested By: When Recorded Mail To: Mogul 1, LLC c/o Philip Hannifin 4274 Mario Road Reno, Nevada 89523

#### **AFFIRMATION**

Pursuant to NRS 239B.030, the undersigned hereby affirms that this document submitted for recording DOES NOT contain a Social Security number.

## WATER RIGHTS QUITCLAIM DEED

This WATER RIGHTS QUITCLAIM DEED ("Deed") is made and entered into this 17th day of February 2017, between MOGUL 1, LLC, a Nevada limited liability company ("Grantor"), and MINTAGE INVESTMENT, INC., a Nevada corporation ("Grantee").

That said Grantor, for and in consideration of the sum of Ten Dollars (\$10.00), lawful money of the United States of America, to it in hand paid by the Grantee, does hereby convey, transfer and quitclaim unto Grantee, all of its right, title and interest in and to the following water rights located in Washoe County, Nevada, to wit:

- A. Proofs of Appropriation of Water for Irrigation V02995 and V02996.
- B. Groundwater Permit 45176, Certificate of Appropriation 12056, and Groundwater Permit 21764, Certificate of Appropriation 5972.

TOGETHER WITH, all and singular, the tenements, hereditaments and appurtenances thereunto belonging or in anywise appertaining, and the reversion and reversions, remainder and remainders, rents, issues and profits thereof.

IN WITNESS WHEREOF, the Grantor has executed this Water Rights Quitclaim Deed the day and year first above written.

**Pay Online** 

\$0.00

Pay By Check

Mailing Address: P.O. Box 30039 Reno, NV 89520-3039

Overnight Address: 1001 E. Ninth St., Ste D140 Reno, NV 89512-2845

Please make checks payable to: WASHOE COUNTY TREASURER

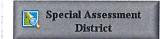
#### Account Detail

Back to Account Detail Change of Address Print this Page **Washoe County Parcel Information** Parcel ID Status Last Update 03865608 5/11/2018 2:06:35 Active AM **Current Owner:** SITUS: MINTAGE INVESTMENT INC O ERMINIA RD WCTY NV 14920 CHATEAU AVE RENO, NV 89511 **Taxing District** Geo CD: 4811 Legal Description

Range 18 Lot D SubdivisionName BELLI RANCH ESTATES Township 19

Tax Bill (Click on desired tax year for due dates and further details)								
Tax Year	Net Tax	Total Paid	Penalty/Fees	Interest	Balance Due			
2017	\$1,745.92	\$1,745.92	\$0.00	\$0.00	\$0.00			
2016	\$1,701.69	\$1,761.25	\$0.00	\$0.00	\$0.00			
2015	\$1,701.11	\$1,701.11	\$0.00	\$0.00	\$0.00			
2014	\$1,701.12	\$1,701.12	\$0.00	\$0.00	\$0.00			
2013	\$1,701.12	\$1,701.12	\$0.00	\$0.00	\$0.00			
				Total	\$0.00			

# Payment Information







#### **Important Payment Information**

- ALERTS: If your real property taxes are delinquent, the search results displayed may not reflect the correct amount owing. Please contact our office for the current amount due.
- For your convenience, online payment is available on this site. E-check payments are accepted without a fee. However, a service fee does apply for online credit card payments. See Payment Information for details.

The Washoe County Treasurer's Office makes every effort to produce and publish the most current and accurate information possible. No warranties, expressed or implied, are provided for the data herein, its use, or its interpretation. If you have any questions, please contact us at (775) 328-2510 or tax@washoecounty.us

This site is best viewed using Google Chrome, Internet Explorer 11, Mozilla Firefox or Safari.

**Pay Online** 

\$0.00

Pay By Check

Mailing Address: P.O. Box 30039 Reno, NV 89520-3039

Overnight Address: 1001 E. Ninth St., Ste D140 Reno, NV 89512-2845


Please make checks payable to: WASHOE COUNTY TREASURER

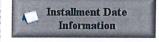
#### Account Detail

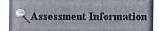
Back to Account Detail Change of Address Print this Page **Washoe County Parcel Information** Parcel ID Status Last Update 03856028 Active 5/11/2018 2:06:35 AM **Current Owner:** SITUS: MINTAGE INVESTMENT INC 3278 MARIO RD WCTY NV 14920 CHATEAU AVE **RENO, NV 89511 Taxing District** Geo CD: 4011 Legal Description Range 18 Lot B SubdivisionName BELLI RANCH ESTATES Township 19

Tax Bill (Click on desired tax year for due dates and further details)							
Tax Year	Net Tax	Total Paid	Penalty/Fees	Interest	Balance Due		
2017	\$2,604.91	\$2,604.91	\$0.00	\$0.00	\$0.00		
2016	\$2,538.91	\$2,627.78	\$0.00	\$0.00	\$0.00		
2015	\$2,533.26	\$2,533.26	\$0.00	\$0.00	\$0.00		
2014	\$2,473.30	\$2,473.30	\$0.00	\$0.00	\$0.00		
2013	\$2,438.56	\$2,438.56	\$0.00	\$0.00	\$0.00		
And the State of Stat				Total	\$0.00		

# Payment Information







#### **Important Payment Information**

- ALERTS: If your real property taxes are delinquent, the search results displayed may not reflect the correct amount owing. Please contact our office for the current amount due.
- For your convenience, online payment is available on this site. E-check payments are accepted without a fee. However, a service fee does apply for online credit card payments. See Payment Information for details.

The Washoe County Treasurer's Office makes every effort to produce and publish the most current and accurate information possible. No warranties, expressed or implied, are provided for the data herein, its use, or its interpretation. If you have any questions, please contact us at (775) 328-2510 or tax@washoecounty.us

This site is best viewed using Google Chrome, Internet Explorer 11, Mozilla Firefox or Safari.

**Pay Online** 

\$0.00

Pay By Check

Mailing Address:

P.O. Box 30039 Reno, NV 89520-3039

Overnight Address: 1001 E. Ninth St., Ste D140 Reno, NV 89512-2845

Please make checks payable to: WASHOE COUNTY TREASURER

#### Account Detail

Back to Account Detail

Change of Address

Print this Page

Washoe County Parcel Information							
Parcel ID	Status	Last Update					
03856029	Active	5/11/2018 2:06:35 AM					
Current Owner: MINTAGE INVESTMENT INC	SITUS: 0 MARIO F	RD					

14920 CHATEAU AVE RENO, NV 89511

Taxing District

4011

Geo CD:

WASHOE COUNTY NV

Legal Description

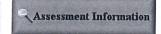
Township 19 Section Lot C Block Range 18 SubdivisionName BELLI RANCH ESTATES

Tax Bill (Click on desired tax year for due dates and further details)							
Tax Year	Net Tax	Total Paid	Penalty/Fees	Interest	Balance Due		
2017	\$1,108.19	\$1,108.19	\$0.00	\$0.00	\$0.00		
2016	\$1,080.12	\$1,117.92	\$0.00	\$0.00	\$0.00		
2015	\$1,077.39	\$1,077.39	\$0.00	\$0.00	\$0.00		
2014	\$1,077.40	\$1,077.40	\$0.00	\$0.00	\$0.00		
2013	\$1,077.40	\$1,077.40	\$0.00	\$0.00	\$0.00		
and the control of th				Total	\$0.00		

## Payment Information







#### **Important Payment Information**

- ALERTS: If your real property taxes are delinquent, the search results displayed may not reflect the correct amount owing. Please contact our office for the current amount due.
- For your convenience, online payment is available on this site. E-check payments are accepted without a fee. However, a service fee does apply for online credit card payments. See Payment Information for details.

The Washoe County Treasurer's Office makes every effort to produce and publish the most current and accurate information possible. No warranties, expressed or implied, are provided for the data herein, its use, or its interpretation. If you have any questions, please contact us at (775) 328-2510 or tax@washoecounty.us

This site is best viewed using Google Chrome, Internet Explorer 11, Mozilla Firefox or Safari.

### **Property Owner Affidavit**

Applicant Name: Mintage Investment LLC	
The receipt of this application at the time of submittal does not guarantee the application complies requirements of the Washoe County Development Code, the Washoe County Master Plan applicable area plan, the applicable regulatory zoning, or that the application is deemed complewill be processed.	or the
STATE OF NEVADA ) COUNTY OF WASHOE )	
l, (please print name)  being duly sworn, depose and say that I am the owner* of the property or properties involved application as listed below and that the foregoing statements and answers herein contained an information herewith submitted are in all respects complete, true, and correct to the best of my know and belief. I understand that no assurance or guarantee can be given by members of Plannir Building.	nd the wledge
(A separate Affidavit must be provided by each property owner named in the title report	.)
Assessor Parcel Number(s): APN 038-671-11, 038-560-28, 038-560-29, 038-656-08, 038-560-30, 038-560-04	
Signed Signed Address 14920 Chartenu Reno, 1295 Subscribed and sworn to before me this 7th day of Market 2018  Notary Public State of Nevada County of Washoe	
Notary Public in and for said county and state  Notary Public in and for said county and state  My App. Expires Jan. 16, 2021	
Owner refers to the following: (Please mark appropriate box.)  Owner  Corporate Officer/Partner (Provide copy of record document indicating authority to sign.)  Power of Attorney (Provide copy of Power of Attorney.)  Owner Agent (Provide notarized letter from property owner giving legal authority to agent.)  Property Agent (Provide copy of record document indicating authority to sign.)  Letter from Government Agency with Stewardship	
= Lotter from Government/Agoney with Glowardship	

